WARBOROUGH and SHILLINGFORD NEIGHBOURHOOD DEVELOPMENT PLAN



2025 Review

Consultation Statement

Contents

ı. Introduction	2
2. Conclusions	3
3. Approach to Consultation	3
4. Consultation and Engagement	4
4.1 NP Area	5
4.2 Scope and Themes	5
4.3 Objectives	5
4.4 Pre-Submission Consultation (Regulation 14 Consultation)	7
4.4.1 Notification	·····7
4.4.2 Feedback Approach	·····7
4.4.3 Analysis	·····7
4.4.4 Issues Raised and Changes Made to the Revised Plan	7
5. Appendices	8
5.1 WSNP consultation strategy	8
5.2 Record of Community Involvement Including Publicity and Engagement	t Material . 10
5.2.1 Warborough Parish Council Stage Gate Reports referenced in 5.2 Reco	2
5.2.2 Figures referenced in 5.2 Record of Community Involvement	25
5.3 People businesses and organisations consulted	68
5.3.1 Consultees Reg 14	68
5.3.2 Consultees Reg 16 based on Reg 14 outcome	80
5.4 Pre-submission Notifications:	88
5.4.1 Consultee Letters and Notifications	90
5.5 List of respondents and responses to Pre-submission Consultation (Regu Consultation)	
5.6 Community Survey From April 2016	
5.7 Glossary of Acronyms and Technical terms	185

1. Introduction

This Consultation Statement has been prepared to fulfil the legal obligations of the Neighbourhood Planning Regulations 2012. These require that when a qualifying body submits a Neighbourhood Plan or a Review of the Plan to the local planning authority it must also provide a Consultation Statement.

Part 5 of the Regulations sets out what a Consultation Statement should contain:

- Details of the people and bodies who were consulted about the proposed neighbourhood plan and explanation of how they were consulted
- A summary of the key issues and concerns raised by the people consulted
- A description of how these issues and concerns have been considered and, where relevant, addressed in the proposed neighbourhood plan

This Consultation Statement sets out:

- The background to preparation of the review of the made 2018 Warborough and Shillingford Neighbourhood Plan (WSNP)
- A summary of the engagement and consultation that has helped to shape and inform the preparation of the Warborough Shillingford Reviewed Neighbourhood Plan (WSRNP)
- Details of those consulted about the WSRNP at the various stages of plan review preparation, and the extent to which efforts were made to ensure the WSRNP was prepared with support and input from the local community
- A description of the changes made to policies as the WSRNP emerged in response to consultation, engagement, and critical review.

The process and techniques involved in seeking community engagement and preparing the Reviewed Submission Plan were appropriate to the purpose of the Plan. The extent of engagement is considered by the Warborough and Shillingford Neighbourhood Plan (WSNP) Steering Committee (SC) to fulfil the obligations set out in the Regulations. The Consultation Statement supports and describes the process of plan making as envisaged through the Localism Act 2011 and the associated Regulations and sets out how it has been applied in for the review of the made WSNP. This has improved the Plan and ensured that it best meets community expectations and the aspirations of the Parish Council.

2. Conclusions

The WSRNP 2025 is the outcome of 2 years of community engagement in various forms. It builds on a set of locally specific planning policies as part of the made WSNP, intended to guide development management decisions on planning applications, so that they better reflect the community's expectations concerning controls and support for development in Warborough and Shillingford.

We have received considerable support and guidance from many sources during the planreview process. We are satisfied that the outcome from that support, and the manner in which updated community aspirations have been captured through the revised and proposed planning policies, provides a neighbourhood plan which builds on the policies introduced in 2018 and lends sufficient support to appropriate sustainable development proposals as they arise.

The WSRNP provides a set of planning policies that seek to support and guide decisions on sustainable development proposals. We believe that the draft WSRNP is a fair reflection of the majority of views expressed by the local community throughout the various stages of plan preparation.

All legal obligations regarding the review of neighbourhood plans have been adhered to by the WSNP SC. The draft WSRNP is supported by a Basic Conditions Report and by this Consultation Statement both of which adequately cover the requirements set out in the Regulations.

Warborough Parish Council has no hesitation in presenting the Plan as a policy document that has the support of the majority of the local community who have been engaged in its preparation.

This Consultation Statement completes the range of tasks undertaken to demonstrate that publicity, consultation, and engagement on the review has been meaningful, effective, proportionate, and valuable in shaping the Plan which will benefit residents in the Warborough & Shillingford Neighbourhood Plan Area by promoting sustainable development.

3. Approach to Consultation

The aims of the Warborough and Shillingford Neighbourhood Plan review consultation process were:

 To involve as much of the community as possible throughout all consultation stages of the Plan review process.

- To carefully consider all feedback so that the Plan review was informed by the views of local people and other stakeholders from the start of the Neighbourhood Planning review process
- To ensure that consultation events took place at critical points in the process where decisions needed to be taken
- To engage with as wide a range of people as possible, using a variety of approaches and communication and consultation techniques
- To ensure that results of consultation were fed back to local people and available to read via the Warborough Parish Council website as soon as possible after the consultation events.
- Guided by external advisors Bluestone Planning, the WSNP SC worked to a consultation strategy which included a plan of consultation activities (see Appendix 5.2).
- At key stages consulted with PC as according to the Decision Making section of the WSRNP Terms of Reference document:

DECISION MAKING

"In accordance with its set-up outside the LGA 1972, the Steering Group cannot make "decisions" on behalf of the Parish Council. It may, of course, in the manner of all working groups, make wide-ranging operational decisions. Those decisions considered significant stage-gates in the process, will be referred, with recommendation, to the Parish Council to be debated at a public meeting. In this way, though much of the work of the Steering Group will be carried out in private, those decisions considered most significant in the process will be taken in public by the Parish Council. These stage gates will be identified by the Steering Group, including its Parish Council appointed representatives, as the review develops. The Parish Council will incorporate identified stage-gates in their meeting agendas as requested by the Steering Group, and work with the Steering Group to ensure they are appropriately recorded."

4. Consultation and Engagement

Given the importance of consultation and engagements, the WSNP SC engaged a wide variety of consultation techniques.

- 4 public meetings thoroughly advertised and well attended
- Walking workshop Morning and afternoon 2.5-hour sessions

- Over 15 every-door-delivered parish magazine articles
- Over 10 email updates (to the village email with 370 members)
- A presence on the Parish Council's website for key documentation
- Posters and notifications on Parish noticeboards

The WSNP SC held open meetings to involve and seek feedback from the whole village at key stages:

- 10 March 2023 Review Workshop, Greet Hall (35 attendees)
- 18 October 2023- Strategic Review, Greet Hall (48 attendees)
- 30 October 2024 Villages Consultation Event, Greet Hall (54 completed attendee surveys)
- Additionally, 15 x People and nature consultations with Landowners and local Biodiversity Champions through the period 8 July – 13 September 2024

Details of all the events and activities, how many people participated and what was discussed, are documented in Appendix 5.2.

4.1 NP AREA

This review focused on the made WSNP 2018. The designated area was consulted on and agreed and has not changed

4.2 SCOPE AND THEMES

The scope and themes of the review remain consistent with those of the made WSNP 2018

4.3 OBJECTIVES

The WSNP Vision, Objectives and Policies cascaded from a strategic direction (vision), thorough to directions of travel (objectives) and ultimately, planning laws (policies) which formed the basis of planning decisions in this parish. During the review, 2 consultation events (March 2023, October 2023) sought to clarify and add detail to the existing Vision and Objectives. A revised Vision and Objectives statement emerged, including minor modifications with an Environmental focus, into which existing objectives, with further clarification around sustainable energy, were structured. These were discussed at public events in March 2023, October 23 and at a 'stage gate' November 2023 WPC meeting, reviewed with SODC and then finalised and presented as a final draft to a WPC Meeting in May 2024. Feedback was given via the website, village magazine and village email. The final version was agreed at the WPC meeting in September '24, published on their website, and is set out below:

/ISION

OBJECTIVES

To preserve and enhance the look and feel of our distinct village, our community spirit, our biodiversity and our countryside, whilst support our identified housing and community needs and ensuring climate change resilience.

Village Character

- To enhance our strong sense of place, community and local rural identity.
- To ensure that new housing development is in character with the villages, protects the Green Belt and offers a high quality of design within the villages whilst minimising impact on views and important spaces.
- To protect the aesthetic beauty of the villages and the income it generates.

Housing

- · To provide existing and future residents with the opportunity to live in a decent homes which meet local needs. especially smaller homes and homes for the elderly, whilst protecting existing affordable housing.
- . To ensure that new development does not cause new, or exacerbate existing. traffic, parking and road safety issues around the village and seeks to improve
- To maximise integration of new development with the existing community.

Community Assets, Services & **Facilities**

- · To provide existing and future residents with the opportunity to live in a decent homes which meet local needs, especially smaller homes and homes for the elderly, whilst protecting existing affordable housing.
- To ensure that new development does not cause new, or exacerbate existing, traffic, parking and road safety issues around the village and seeks to improve it.
- To maximise integration of new development with the existing community.

Economy & Tourism

· To enhance the prospects for local businesses by supporting plans for village amenity premises.

Environment

- · To seek opportunities for landscape, recreational. biodiversity and nature net gain whilst minimising the environmental impact of new development and enhancing landscape nature recovery.
- To ensure relevant agencies work together to provide adequate surface water draining and reliable sewerage
- To ensure new development does not cause any new, or exacerbate existing. risk of flooding, water drainage and sewage problems and where possible mitigates existing problems.
- To ensure Climate Change resilience

VC1-Development Principles and the Character of the Villages

H1-Housing Mix

C1-Community

E1-Enhancement of Employment Facilities

ENV1-Protecting and Enhancing Biodiversity

POLICIES

VC2-Landscape &

H2-Infill

C2-Improvements to Community Assets

C3-Local Green

ENV2-Flood Risk Mitigation & Management

ENV3-The Energy Hierarchy

VC4-Dark Night

VC3-Important Local Views

H4-Parking

H3-Active Travel

H5-Safeguarding Affordable Housing

4.4 PRE-SUBMISSION CONSULTATION (REGULATION 14 CONSULTATION)

4.4.1 Notification

Pre-submission consultation took place over a 7-week period from 9am on Friday, 15th November 2024, to the closing date for receipt of representations on 5pm on Thursday, 2nd January 2025, to allow for Christmas holidays. Publicity for this consultation is included in Appendix 5.4. It included notification posters, emails to residents, an article in the parish newsletter delivered to every door and material on the parish website.

Hardcopies of all reports and notifications were available in St Laurence Church, with specific opening times each week. We asked the community to let us have their views on the draft WSNP revision, highlighting anything they thought needed to be changed and made it clear that their responses and comments would help us to finalise the revised WSNP for submission. We explained that a further consultation would take place before review by an independent examiner.

Formal e-mails (Appendix 5.4) inviting comments on the pre-submission documents were emailed to statutory consultees listed in Appendix 5.3,1. 10 statutory consultees commented.

Local organisations and businesses, adjoining parishes, and landowners (listed in Appendix 5.3.1) were all e-mailed (Appendix 5.4), 75 commented.

4.4.2 Feedback Approach

10 Statutory consultee submissions were received. 75 from non-statutory consultees and 146 comments were received from SODC. These are listed in section Appendix 5.5.

The local response to the regulation 14 consultation was limited from the modest electoral role of 787. The summary of the feedback forms and accompanying material received, once multiple submissions from electronic and physical deliveries were reconciled, is contained in the PC stage gate report dated 12 March 2025.

The log of residents' submissions is included in Appendix 5.5 under the non-statutory consultee table.

4.4.3 Analysis

All Statutory consultee, non-statutory consultees and the 146 comments received from SODC were analysed with the results captured in Appendix 5.5

4.4.4 Issues Raised and Changes Made to the Revised Plan

Summaries of issues raised and changes to the Plan are summarised in the PC stage gate report dated 12 March 2025.

5. Appendices

5.1 WSNP CONSULTATION STRATEGY

The table below shows the stages of the WSRNP, its purpose, the consultation method employed by the SC and who else was involved. Statutory stages are highlighted in blue; recommended stages are in light grey.

Stage	Purpose	Consultation method	Who to involve
Area Designation	Confirm the area to which NDP policies will relate	Not required for review. No change	N/A
Launch	Encourage volunteers; identify new steering committee members	Village email 10 Jan 2023 and open drop-in recruitment session 27 January 2023 11:30am-1pm, widely publicised	Community
Scoping	Scope the NP	Scope - No change. As confirmed in the 10 March 2023 Review Workshop public consultation, held in the Greet Hall	Community
	Vision & Objectives	Agreed vision unchanged; objectives moderated as result of emerging policy changes e.g. NPPF, LP, Climate Changes, NP policies Objectives – Changes agreed and detailed in section 4.3	Steering Committee Community
	Update Village requirements	Village requirements were invited at two public events, held in March '23 and October '23. Results independently collected, analysed and published on each occasion, with a final village consultation pre-Reg 14 submission event in October '24	Steering Committee Community

Stage	Purpose	Consultation method	Who to involve
Sustainability Appraisal	There was no village support for a site allocation in addition to that allocated in the 2018 NP for 29 houses (Six Acres)	As confirmed in the 18 October 2023 Strategic Review public consultation, held in the Greet Hall, conclusion was no further action needed	
Sustainability Appraisal Scoping Report	Not required	N/A	N/A
Pre-	To consult on the draft WSRNP	Statutory consultation (6 weeks statutory)	Statutory consultees
submission WSRNP			Community
			Other stakeholders interested in the Plan
Final submission	To consult on final WSRNP	Statutory consultation (6 weeks)	Statutory consultees
WSRNP	documentation (Plan,		Community
	Sustainability Appraisal Report, Basic Conditions Statement and Consultation Statement		Other stakeholders interested in the Plan
Referendum	To ask the community if it wants South Oxfordshire District Council to use the Neighbourhood Plan for Warborough and Shillingford to help it decide planning	Referendum if required – to be confirmed post examiners report	Community

Stage	Purpose	Consultation method	Who to involve
	applications in the neighbourhood area		

5.2 RECORD OF COMMUNITY INVOLVEMENT INCLUDING PUBLICITY AND ENGAGEMENT MATERIAL

The table below provides a complete inventory of community involvement, including land owner engagements and all public meetings. All publicity is included in separate appendices (5.4 Publicity and Engagement Material, and 5.5 Pre-Submission Notification). All publicly available records are located on the <u>Warborough Parish Council website</u>.

Key:

Public Meeting	
Delivered to every household	
PC Stage Gate Reports and Approvals	

Date	Engagement / Discussion	Note / Reference Link	Figures #
4.1.23	Warborough and Shillingford Parish	Latest version -	
	Council agrees WSNP SG (Neighbourhood	https://www.ws-	
	Plan Steering Group) agreed Terms of	pc.org.uk/wp-	
	Reference	content/uploads/2025/02/WS-	
		NP-Steering-Group-	
		<u>TORo6.02.25.pdf</u>	
11.1.23	Invitation to all residents to help	Email	Figure 1
26.1.23	WSNP SG meet new village volunteers @	In person at St Laurence Hall	Figure 2
	Coffee Morning Drop-in at St Laurence Hall		
26.1.23	Follow-up to attendees interested in joining	Email	Figure 3
	re: meeting & agenda		
3.2.23	WSRNP SC Inaugural Committee Meeting	In person & MS Teams	
		https://www.ws-	
		pc.org.uk/neighbourhood-	
		<u>plan/</u>	
3.3.23	WSRNP SC Committee Meeting	In person & MS Teams	
		https://www.ws-	
		pc.org.uk/neighbourhood-	
		plan/	
	Review Workshop - Article added to the NP	Website placement	Figure 4
	area on the PC website		

	Review Workshop Posters placed on the four village notice boards	Physical copies of the invitation placed in Parish Notice Boards	Figures 5 - 8
Mar 23	Promoting the Review Workshop	Parish Magazine Article	Figure 9
10.3.23	Review Workshop – Agenda and Scoping Slides	PowerPoint Deck used on 10.3.23	Figure 10
10.3.23	Public Meeting - Review Workshop	Greet Hall	
12.3.23	Review Workshop - Results	Thank you note sent via village email	Figure 11
29.3.23	Review Workshop – Results as analysed and presented	Excel spreadsheet	Figure 12
31.3.23	WSRNP SC Committee Meeting	In person & MS Teams https://www.ws- pc.org.uk/neighbourhood- plan/	
3.4.23	Parish Council Stage Gate Report – Working group established, scoping workshop delivered, engagement with SODC, consultants and advisors, treasury update, and proposed next steps	Appendix 5.2.1	In section 5.2.1
5.5.23	WSRNP SC Committee Meeting	In person & MS Teams https://www.ws- pc.org.uk/neighbourhood- plan/	
Apr 23	Community update	Parish Magazine Article	Figure 13
9.6.23	WSRNP SC Committee Meeting	In person & MS Teams https://www.ws- pc.org.uk/neighbourhood- plan/	
June 23	Community update	Parish Magazine Article	Figure 14
7.7.23	WSRNP SC Committee Meeting	In person & MS Teams https://www.ws- pc.org.uk/neighbourhood- plan/	
4.8.23	WSRNP SC Committee Meeting	In person & MS Teams https://www.ws- pc.org.uk/neighbourhood- plan/	
1.9.23	WSRNP SC Committee Meeting	In person & MS Teams https://www.ws- pc.org.uk/neighbourhood- plan/	
Sept 23	Promoting Strategic Review Public Meeting on 18.10.23	Parish Magazine Article	Figure 15
17.9.23	Message to village email group promoting the Strategic Workshop on 18.10.23	Email	Figure 16

6.10.23	WSRNP SC Committee Meeting	In person & MS Teams https://www.ws- pc.org.uk/neighbourhood- plan/	
Oct 23	Community Update – Reminder on Strategic Review Public Meeting 18.10.23	Parish Magazine Article	Figure 17
12.10.23	Reminder message to village email group for the Strategic Workshop on 18.10.23	Email	Figure 18
18.10.23	Strategic Review Worksheet used in the event on 18.10.23	Word document	Figure 19
18.10.23	Strategic Review Presentation used in the event on 18.10.23	PowerPoint Presentation	Figure 20
18.10.23	Public Meeting – Strategic Review	Greet Hall	
24.10.23	Thank you not to the village for inputs during the 18.10.23 strategic review	Email	Figure 21
30.10.23	Parish Council Stage Gate Report – Community event in October (Strategic Review), further engagement with SODC, objectives review, exploring design code opportunities, started biodiversity initiative, and proposed next steps	Appendix 5.2.1	In section 5.2.1
3.11.23	WSRNP SC Committee Meeting	In person & MS Teams https://www.ws- pc.org.uk/neighbourhood- plan/	
3.11.23	Inputs received, with analysis, from residents as recorded on the feedback forms at the Strategic Review Workshop 18.10.23	Excel Spreadsheet	Figure 22
19.11.23	Bluestone Hosted Warborough and Shillingford Walking Workshop - Invitation	Community email	Figure 23
29.11.23	Handout provided to the residents who joined the Bluestone Hosted Warborough and Shillingford Walking Workshop	Word document	Figure 24
29.11.23	Bluestone Hosted Warborough and Shillingford Walking Workshop	Collecting information on views, gaps, heritage assets	
8.12.23	WSRNP SC Committee Meeting	In person & MS Teams https://www.ws- pc.org.uk/neighbourhood- plan/	
Dec 23	Community Update	Parish Magazine Article	Figure 25
12.1.24	WSRNP SC Committee Meeting	In person & MS Teams https://www.ws- pc.org.uk/neighbourhood- plan/	
29.1.24	Ferry House site visit to meet with the owners of the derelict buildings to discuss village character improvement	Meeting Minutes in Word document	Figure 26

2.2.24	WSRNP SC Committee Meeting	In person & MS Teams	
		https://www.ws- pc.org.uk/neighbourhood-	
		plan/	
Feb 24	Community Update	Parish Magazine Article	Figure 27
1.3.24	WSRNP SC Committee Meeting	In person & MS Teams	87
		https://www.ws-	
		pc.org.uk/neighbourhood-	
		plan/	
3.4.24	WSRNP SC Committee Meeting	In person & MS Teams	
		https://www.ws-	
		pc.org.uk/neighbourhood-	
Aprilai	Community Update	plan/ Parish Magazine Article	Figure 28
Apr 24	Proposed re-structuring of our visions &	Parish Magazine Article See SC minutes 5.5.24 -	In section
1.5.24	objectives was presented to the PC at their	https://www.ws-	5.2.1
	meeting on 1st May, and approved by them	pc.org.uk/neighbourhood-	5.2.1
	meeting on ise maj, and approved by enem	plan/	
5.5.24	WSRNP SC Committee Meeting	In person & MS Teams	
		https://www.ws-	
		pc.org.uk/neighbourhood-	
		<u>plan/</u>	
June 24	Community Update	Parish Magazine Article	Figure 29
21.6.24	WSRNP SC Committee Meeting	In person & MS Teams	
		https://www.ws-	
		pc.org.uk/neighbourhood-	
	Villago compultation on an dated vision 0	plan/	
21.6.24	Village consultation on updated vision & objectives had produced no feedback from	See SC Meeting Minutes 21.6.24 - https://www.ws-	
	the parish	pc.org.uk/neighbourhood-	
	the purish	plan/	
July 24	Community Update	Parish Magazine Article	Figure 30
8.7.24	People and Nature Study Research - J	Conversation with J	
	Blackstone, Manager North Farm -	Blackstone regarding a	
	Conversations via WhatsApp	meeting	
10.7.24	People and Nature Study Research - J	Discussion with J Blackstone	
	Blackstone, Manager North Farm - Meeting	about biodiversity on the	
	Doorloand Nature Ct., Jan D. 1 D. 11	North Farm	
12.7.24	People and Nature Study Research - David	Conversations with David Seymour about Warwick	
	Seymour - Email	_	
15.7.24	•	Spinney	
15.7.24	People and Nature Study Research - J Blackstone, Manager North Farm –	_	
15.7.24	People and Nature Study Research - J	Spinney Follow up questions for J	
15.7.24	People and Nature Study Research - J Blackstone, Manager North Farm –	Spinney Follow up questions for J	

20.7.24	People and Nature Study Research - Steve	Discussion with Steve Ash on	
	Ash – Email	sending a village	
20.7.24	People and Nature Study Research - Steve	questionnaire on biodiversity Follow up questions with	
30.7.24	Ash – Email	Steve Ash	
8.8.24	People and Nature Study Research - Steve	Discussion with Steve Ash on	
	Ash - Email	sending a document with	
		biodiversity questions	
12.8.24	People and Nature Study Research -	Discussion with Verenique	
	Verenique Beviere - Meeting	Beviere about biodiversity at	
0	Doomlo and Nature Ctudy Doosensh David	Cook Farm Further conversations with	
13.8.24	People and Nature Study Research - David Seymour - Email	David Seymour about	
	Scymour - Emair	Warwick Spinney	
13.8.24	People and Nature Study Research - Jenny,	Conversation with Mike	
	Dorchester Parish Clerk and Mike Corran,	Corran and Dorchester Paish	
	Chair of Dorchester Parish Council - Email	Council Clerk relating to	
		biodiversity at the Lagoon	
16.8.24	WSRNP SC Committee Meeting	In person & MS Teams	
		https://www.ws-	
		pc.org.uk/neighbourhood- plan/	
24.8.24	People and Nature Study Research - David	Information from David	
24.0.24	Seymour - Email	Seymour about parish	
		butterflies	
30.8.24	People and Nature Study Research - Robin	Information from Robin	
	McClelland - Email	McClelland on tree and	
		hedgerow planting within the	
		parish	T
4.9.24	Proposed minor change to the wording of the housing objective was agreed by the	See SC Meeting Minutes 12.9.24 - https://www.ws-	In section
	team and shared at Sep PC meeting and	pc.org.uk/neighbourhood-	5.2.1
	approved	plan/	
11.9.24	People and Nature Study Research - Edel,	Conversations with the	
	Benson Area Nature Group - Email	Benson Area Nature Group	
		about Warwick Spinney and	
		the Flood meadows	
12.9.24	WSRNP SC Committee Meeting	In person & MS Teams	
		https://www.ws-	
		pc.org.uk/neighbourhood- plan/	
Sept 24	Community Update	Parish Magazine Article	Figure 31
13.9.24	People and Nature Study Research - Tom	Conversations with the	1 15010 31
-J·J·=T	Stevenson, Benson Area Nature Group -	Benson Area Nature Group on	
	Email	a species list for Warwick	
		Spinney	
4.10.24	WSRNP SC Committee Meeting	In person & MS Teams	

		https://www.ws-	
		pc.org.uk/neighbourhood-	
0.4		plan/	T.
Oct 24	Community Update	Parish Magazine Article	Figure 32
Oct 24	Village Consultation – Poster	Printed and placed in notice boards	Figure 33
6.10.24	Village Consultation - Initial Invitation	Email to village community	Figure 34
Oct 24	Village Consultation – Poster placement	Posters in all village notice boards	Figures 35 - 38
Oct 24	Village Consultation – Leaflet Drop	Leaflet hand delivered to every house in Warborough and Shillingford	Figure 39
23.10.24	Village Consultation - Reminder Invitation	Email to village community	Figure 40
Oct 24	Village Consultation – Presentation pack used at the event containing all the information needed for village feedback, printed and available on each drop in table with a SC member to answer all questions	Pdf pack	Figure 41
30.10.24	Village Consultation – Event	Greet Hall	Figures 42 - 44
31.10.24	Village Consultation - Thank you	Email to village community	Figure 45
Nov 24	Village Consultation - Summary of the feedback received from our village community	Word document	Figure 46
1.11.24	WSRNP SC Committee Meeting	In person & MS Teams https://www.ws- pc.org.uk/neighbourhood- plan/	
6.11.24	Parish Council Stage Gate Report – Village consultation event, proceeding to Regulation 14, review of policies with regard to changes in Local and National Policy, completed View, Flood and Pedestrian reports, engaged Bluestone for Design Code and Character Appraisal help, expanded to Landscape and overall NP support, drafted underlying information for Climate Resilience and Dark Skies policies, completed the People and Nature Strategy and drafted the WSRNP	Appendix 5.2.1	In section 5.2.1
Dec 24	Community Update	Parish Magazine Article	Figure 47
31.1.25	WSRNP SC Committee Meeting	In person & MS Teams https://www.ws- pc.org.uk/neighbourhood- plan/	
7.2.25	KMC confirmed with School	re: Forest School LGS	
21.02.25	WSRNP SC Committee Meeting	In person & MS Teams	

Mar 25 7.3.25	Community Update WSRNP SC Committee Meeting	https://www.ws- pc.org.uk/neighbourhood- plan/ Parish Magazine Article In person & MS Teams https://www.ws- pc.org.uk/neighbourhood- plan/	Figure 48
19.3.25	Parish Council Stage Gate Report – Progress impacted by the Plough Field Planning Application appeal. With support from Bluestone Planning, and SODC, all Reg 14 comments received and carefully considered responses agreed, consultation statement being completed, and recommend that the PC progresses the next draft of the WSRNP to SODC for their 2-week plan review The Parish Council to hold an EGM in March to decide whether to submit it to SODC	Appendix 5.2.1	In section 5.2.1
Mar 25	Community Update	Parish Magazine Article	Figure 49

5.2.1 Warborough Parish Council Stage Gate Reports referenced in 5.2 Record of **Community Involvement**

Report issued to Parish Councillors 03 April 2023

Warborough & Shillingford Neighbourhood Plan Steering Group Internal Report to the Parish Council - April 2023

2. Purpose 4. Significant activities..... 5. Public engagements 6. Treasury update 7. Next Steps Options:...

Appendix A - Community kick-off and appeal for team members (January 27 2023) Appendix B – Scoping workshop (March 10 2023)

1. Summary
Since the WPC's decision in famuary to task the Steering Group with the review of the WSWP, the team has re-grouped and been joined by new volunteers. Working relationships have been revised with 500C and proposals from GFO are now subject to appropriate funding being secured. Working groups have been established to look at policies and oversecommunity engagement. A Scoping Workshop was attended by 35 villagers and the steering group is assessing the output to plan the next phase of the review. Consultation events are summaried in the Appendices and will be included in the Consultation Statement for formal submission in due course.

2. Purpose
This document contains a report to the Parish Council summarising the activities of the Neighbourhood Plan Review Seering Group from January – March 2023 and sets out our plans for the next planes of activities for agreement. It should be read in conjunction with minutes from our meetings (available from the PC website and/or PC representatives to the steering group).

Background
 Terms of Reference were agreed at the Parish Council meeting in January 2023 and the steering group were tasked with recruitment of new members, securing professional advice and scoping out and planning the review of our Neighbourhood Plan.

For councillors' information, further details of the neighbourhood plan review process can be found at: https://neighbourhoodplanning.org/wp-content/uploads/How-to-implement-monitor-and-review-your-made-neighbourhood-plan-2019.10.11.pdf

In particular this document notes the following factors that need considering as part of a review:

- Effectiveness of existing plan
 Changes to national legislation and policy
 Changes to local policy
 Changes to local circumstances and evidence
 Changes to local opinion

4. Significant activities

ving is an overview of key activities undertaken during this phase:

- he following is an overview of key activities undertaken during this phase:

 Establishment of NP review team (7 of the original team stepped forward, 5 new members,
 additional co-opted volunteesy);
 Declarations of Interest lodged with clerk as advised by SDDC;
 Terms of Reference finalised and published on WPC website;
 Election of Chair and Departy Chair;
 Agreement of roles and reoporabilities;
 Engagement with SDDC to obtain information about planning applications in order to assess
 effectiveness of existing policies.
 Working party set up to review policies in more recently made plans to look for opportunities for interested plans to look for opportunities for interested perfectiveness.

- Working party set up to review pickies in more recently made plans to look for opportunities for improvement/strephening of W&S policy (increase). Regular weekly updates with SODC atholice (ficinate Rica): Engagement with Commissing Frat Ordentine (EOT) to discuss external advisory role once funding is available; Scoping work/bing in-form leann of changes to local opinion; Serving Work/bing in-form leann of changes to local opinion; Serving work/bing in-form under spullished on WWC weeklors. Serving Work/bing in-form under spullished on WWC weeklors.

5. Public engagements

- Local coffee morning on Friday 27th January, 11.30am-1pm, St Laurence Hall, Warborough to
- Local coffee minimal, on Indiay 2.7: January, 11. Skim 1pm, 3.4 surence Hall, Wathorough to engage the community and attract new members to the team (Appendix 4.5).

 Scoping workshop on Friday 10° Mutrit, 6-Bym, Greet Hall, Wathorough. The purpose of this meeting was to understand the setter of changes to local opinion intent the plan was made and to seek understanding of the community's views on the objectives therein, and the effectiveness of the politics in meeting them (Appendix 2).

6. Treasury update
Neighbourhood Plan funding is no longer available from the District Council, but solely through the mechanisms of Locality grant awards. Funding arrangements for the financial year 2023-4 have yet to be published, but based on arrangements in previous years we expect to be able to access £LDK basefunding with a further £EK of additional grant funding available of creating criteria are set (for example, if we decided to incorporate a design code as part of an updated neighbourhood plan). W

have discussed our requirements with CFO and received a proposal for the following packages of

- General advice and consultancy (call-off hours); Support with formal community questionnaire: printing, distributing and analysing results; Specific effort around regulation 16 (including writing basic conditions statement); Production of a design code.

The team have yet to make a final decision on which packages they require and the timings of the grant applications to pay for them, which needs careful consideration due to the need to have all work requested under one grant complete before a further grant application can be made.

Options:

There

	Option 1	Option 2 Material	Option 3 Material ++
Nature of changes	Could include: Correcting errors Supdating references	Could include: additional detail to existing policy e.g. adding a design code in the allocations if these won't change the nature of the plan	Could include: new allocations (although there may be some instances where these wouldn't change the nature of the plan) changes to settlement boundary changes to Plan area new policies
Overview of process	Agree change with Council No consultation No Examination	Regulation 14 consultation Regulation 16 publication	Regulation 14 consultation Regulation 16 publication Examination Referendum

The expectation of the group at this stage is that the neighbourhood plan review process will result in modifications that would sit in Option 2 – regulatory consultations and examination but no referendum – although this will become clearer as specific policy changes emerge. These changes are necessary to ensure our NP policies remain robust in the planning decision-making framework and are based on the following:

- he based on the following:

 Evidence from the scoping workshop that suggests the community might support the reviewed plan incropracting policies around biodiversity and sustainable development as well an increased clarify around Village Character

 Evidence from intal feedback of the policy working group that there have been:

 a) moderate changes in planning laves which impact our policies

 b) changes in the focus of NPs which now encourage further definition of some aspects eg

 Design Codes

 c) policies in other made NPs that might help us improve our existing policies on village

 character, infill, and heritage assets

 of mey policies in other NPs, for exempt, on flood risk protection (which we were advised not

 to include in the initial plan despite there being overwhelming evidence of community

 support). support).

Proposed Next Steps:
The Steering Group propose in the next stage (expected to last approximately four months) to extend the evidence base of potential changes including:

- Using newly published census data to understand changes in baseline data that impacts

- Using newly published cersus, data to understand changes in baseline data that impacts upon evidence have used for policies;

 Continue to research other NPs to seek out best practice policies;

 Abate grant application to Locality to formally reproject GO as external consultants;

 Leverage CFO to document changes in national and local policies prior to their writing basic conflictions statement;

 Use outputs from scoping workshop to produce, distribute and obtain results from community questionnaire, under the guidance of CFO and SODC.

Appendix A - Community kick-off and appeal for team members (January 27 2023)

The updated terms of reference documented membership of the review team: all members (who wished to continue) from the original NP team together with any new volunteers coming forward from the community.

New members were sought from the community via the following mechanism:

E-mail to the village group advertising a 'drop-in' event, figure 1:

what is made. The distribution of the distribu Why it imported.

Beginned to deal kingular transfers under opt tops for it, a terminal related with long pulsary from the total autority and analysis of contract to the proposal contract to the contract total contract to the contract total contr

Companished

National Things the spheroing regard to be indicated.

National Things to be a place of a part to be indicated.

National Things to be a place of the partial of the partial of a place of the partial of t



A number of Parishioners (7) responded to this e-mail with their apologies, saying they would like to A footback of Parasitudes () (Prepoduced up and exhaust with use participes, syring ture you'do are to be involved, but were unable to attend. 10 members of the community attend (figure 2) held in St. Laurence Hall—some were keen to be fully involved; some were happy to be co-opted for tasks that were relevant to their skills/interests, others were just seeking information. For the latter, even were relevant to their skills/interests, others were just seeking information. For the latter, even seen as follow-ups to double-check our understanding and ensure there was no accidental exclusion (Figure 3).

Execution (rigider 3). Everyone who had either sent apologies, agreed to be involved or happy to be co-opted were invited to the first Steering Group meeting on Friday 3rd February 2023, where roles and responsibilities were agreed. To ensure there was an opportunity for those not on the village e-mail to be involved, a request for helpers was published in the February 2023 Parish Magazine (Figure 4). It generated one further offer to help with behind the scenes running of community events.

3 Drop-in Folious-up armail in care to not you in present and thosic you for joining as today, not appeared to be passed by marking the K-agrand to present the reservoir can in highbourhood Plan. pages of the layer and setting much to remain substrates to ment up to appear of the layer and setting much to remain substrates to ment up to make and advanced by the streeting group that well conduct makes and advanced by the streeting group that well conduct.


that understanding is that you may be available for specific work at some point in the project, and that you would like to be loop in formed, but are not interested as joining the storing group did tion. init althought in prompt.

As you may have, the M-branet consult with the increase only to ensure that the plan in commonthy bed your can execute Commission.


Supposed to the 2018 for which disease the supposed to opposed to the control of the commonthy of the common of the common

premain. We link for each of the passed coappears where their permain. We link for each the bearing from you at these events. By well also be presented to the PC at their country enemy by the 2 country country for each permain country. If there are any specific issues that you wish to share, please-due't besitate to contact the givery on <u>your depley NY lefters show that your second or an interest the givery on the state of the second or the se</u>

Total Yellago recode YOU the a proof to the state of the







Report issued to Parish Councillors 30 October 2023

Warborough & Shillingford Neighbourhood Plan Steering Group Internal Report to the Parish Council November 2023

Contents

	Summary
	Purpose
i.	Background
l.	Significant activities
i.	Public engagement.
i.	Treasury update - TBC MEGAN
	Next Steps
	pendix A – Community Steering Workshop (October 18 2023)
į	A1. Event Overview
ļ	A2. Steering Worksheets Numerical Output
1	1. Views
2	2. Environment
2	1 Housing

1. Summarv

4. Infrastructure & Assets

Since the WPC's last decision to decision in April to task the Steering Group with the scoping the review and formulating changes to the NP, serious delays have been caused by the failure of Locality.Org to release funding for NPs, required to engage CFO and, for example to conduct a village

With the guidance of SODC, however, and with the input from March's scoping event the team I a Community Steering Event in October. CFO provided industry updates and detailed summarie proposed areas to investigate were also presented by the SC. With this context, relicitents were asked to provide feedback which would steer the Steering Group. Consultation results as summarized in the Appendices and will be included in the Consultation Steerment for formal submission in due course.

The PC is asked to consider and formally vote on the proposed Next Steps, outlined below in

This document contains a report to the Parish Council summarising the activities of the Neighbourhood Plan Review Steering Group from March -October 2023 and sets out our plans for the next phase of activities for agreement. It should be read in conjunction with minutes from our meetings (available <u>from the PC website</u> and/or PC representatives to the steering group), and in the context of interim updates provided at monthly PC meetings.

3. Background

lative planning application having been re-submitted for Cuckoo pen and developers With a seculative planning application having been re-submitted for Cuckoo pern and developers showing been interest in Pough Field, together with 500C sen end 2 year land supply. It is imperative that the WSNP is reviewed in a timely flashion. Having conducted a preliminary review of changes to policies that would be available, together with a review of views expressed in the March community event, Sterring Committee sentiment, and the freedback from the October village Steering event, it is clear that there is consensus around what the NP should continue to focus on, namely the protection and enhancement of the community. Unlike during the development of the original plan, there is no requirement to deliver housing.

4. Significant activities

- e following is an overview of key activities undertaken during this phase:

 PC representation M Harison susappord out for N Nadedows, who submitted materials to support Locality org funding application, and provided follow-up support for the clerk; in Ccticber, M Harison resumed her involvement and N Meadows stood down Engagement with SOCt to undertand opportunities for improvements to existing policies and risks/options regarding loss of 5 yr land supply

 Review of policies with regard to changes in Local and National Policy

 in October, Engagement with Community First Oxfordshire (EFO) for oversight

 Attended EFO event no local community planning engagement

 Discussions with SOC & GFO regarding Design Code and Landscape Character Assessment opportunities

- opportunities Kick off of Biodiversity initiative Preparing and presenting material for Steering Event, including Feedback Worksheets Steering Group monthly meeting minutes published on WPC website

5. Public engagement

The the period this report covers there has been a public event which is covered in more detail in Appendix A: Community Steering event on October 18, 2023 in the Greet Hall. The output represents broad agreement which can is used to direct the Steering Group's proposed next steps.

6. Treasury update – TBC MEGAN

Funding was applied for and received. The Clerk is managing the funds under direction of PC Councillor acting as Treasurer. Expenses to date include event printing and one invoice for CFO consultancy services has been submitted and is being reviewed.

7. Next Steps

7. Next Steps We continue to expect that the neighbourhood plan review process will result in modifications that would six in Option 2 – regulatory consultations and examination but no referendum – although this will become clearer as specific policy changes emerge.

	Option 1	Option 2 Material	Option 3 Material
Nature of changes	Could include: in correcting errors updating references	Could include: > additional detail to existing policy e.g. adding a dinign code > new adocations if these won't change the nature of the plan	Could include: In new allocations (although there may be some instances where these wouldn't change the nature of the plan) I changes to settlement boundary I changes to Plan area I new policies
Overview of process	Agree change with Council No consultation No Examination	Regulation 14 consultation Regulation 16 multiparties	Regulation 14 consultation Regulation 16 publication Examination Referendum

These changes are necessary to ensure our NP policies remain robust in the planning decision-making framework and are based on evidence where the scoping workshop is consistent with the Steering Event feedback (See Appendix A), including:

- a) incorporating policies around biodiversity, sustainable development, and flood protection
 b) increased clarity around Village Character, specifically regarding the value of special views,
 local green spaces, and important green gaps
 c) the development of a Design Code, to provide clear examples of 'what good looks like' to
- vi we uversopment or a uvergo Look, to provote clear examples of What good looks like to enable clearer interpretation of the Village Character Policy, including an infill definition of moderate changes in nationals and local planning policies which impact WSNP policies (gg, housing mix parking) of investigation of derectic dwellings whose renovation would improve the character of the Willage, which may result in new homes.

Proposed Next Steps:

The Steering Group propose in the next stage (expected to last approximately four months) to extend the evidence base of potential changes and draft proposals including:

- 1. Plan collection of underlying evidence for, and development of, a draft biodiversity policy Plan collection of underlying evidence for, and development of, a draft biodiversity p. Draft a sustainable energy policy. Draft an updated draft Assets List to underpin the Assets and Infrastructure policies. Investigate the intentions of the conners of derelict buildings at "Terry Point". Secure consultants and develop a Design Code "
 Secure consultants and develop a Landscape Assessment "
 Draft a Views and / or Green Gaps policy, if possible "

- Draft a revised Local Green Space policy, if appropriate *
 Draft a renewed Village Character Policy *
- - * Dependent on additional funding which will be sought from Locality.org

Appendix A – Community Steering Workshop (October 18 2023)

A1. Event Overview
Held in the Greet Hall at 7 pm ag October 18m 2023, the event was attended by 46 residents, a
District Councillor and one developer representative. The Steering Group sought feedback from the
community to indicate where their focus should be directed with regard to specific aspects of the review, namely

Village Character, to explore support for expansion of

- Design Code
 View restart.
- Green Spaces, Distinctiveness of Settlements, Green Gaps
 Identification of areas for character improvement

- Biodiversity & Nature Recovery, including identifying resources
 Flooding
 Sustainable development

Housing, to identify support for

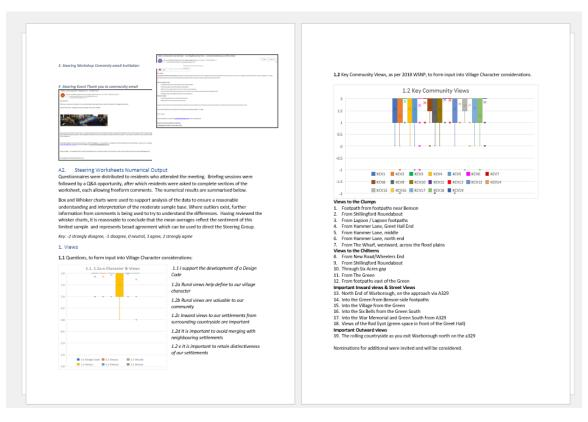
- housing sources and preferences
 Infill policy changes
 Any additional protections
- Community Assets, to identify

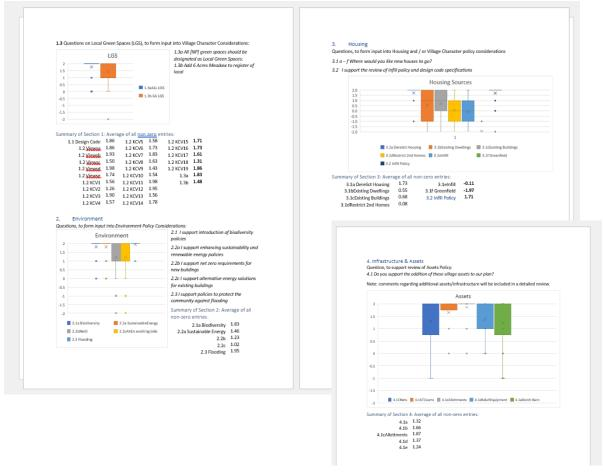
Additional assets for protection

CFO were invited to set the scene regarding



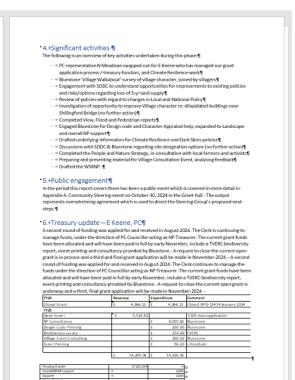


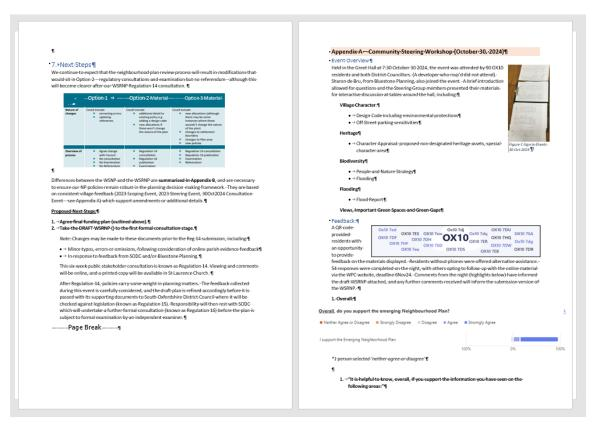





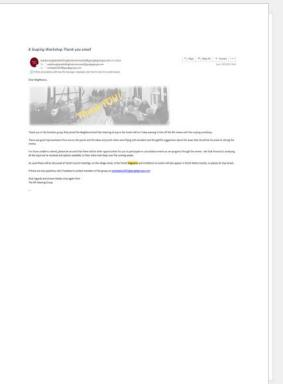
Report issued to Parish Councillors of November 2024



















Report issued to Parish Councillors 12 March 2025

Warborough & Shillingford Neighbourhood Plan Steering Group Internal Report to the Parish Council EGM Stage gate March 2025

-		
2	Purpose1	
3	Background1	
4	Significant activities	
5	Public engagement 2	
6	Treasury update – E Keene, PC	
7	Next Steps2	
	ppendix A – Regulation 14 Consultation Report	
	Comments: 4	ļ

Summary
 Since the WPC's last decision to support Regulation 14 Public Consultation, and following the successful Village consultation event on 30 Oct 2004 the steering group proceeded to Regulation 14 consultation for the Wurbcrough & Shillingfron Reviewed Neighbourhood Pien (NSRNP). At November's PC meeting, the PC agreed that the NP team proceeded with the Stage gate agreed actions, and have provided regular updates to the WPC monthly meetings, advised by SODC and

The responses from the Public Consultation are detailed in a Consultation Statement and are summarised in Appendix A. The team, together with Bluestone, and with advice from SODC have carefully logged and considered every consultation response. The next step is to proceed to Regulation 15, by submitting the plan to the district council.

2. Purpose
This document contains a report to the Parish Council summarising the activities of the
Neighbourhood Plan Review Steering Group from October 2024 – Match 2025 and sets out our plans
for the next phase of activities for agreement. It should be read in conjunction with minutes from
our meetings (available from the PC website and/or PC representatives to the steering group), and in
the context of interim updates provided at monthly PC meetings.

This stage-gate requires the Parish Council to consider whether to forward the WSRNP to the District Council, the next step in https://example.com/bearthcode/

During this time frame, the Plough Field application for 90 houses which had been refused by the Library was the rained the appeal and process and a process with a rained been related by the Library was the rained to appeal and the appeal and the appeal and the appeal and the appeal was the support of the appeal was the set at a process and appeal and appeal and appeal was the support of the appeal was the appeal and the appeal and the appeal and the appeal was the support of the appeal was the appeal. A process and the appeal and the appeal and the support of the appeal and the process and the appeal and the Paraming, significant purposes was achieved Paraming purposes was achieved Paraming

4. Significant activities

Following Regulation 14, planning policies now carry limited weight.

With support from Bluestone Planning, and SODC, we have reviewed all comments received and carefully considered how we would response to them.

Vie have completed the Consultation Statement, which outlines all consultation throughout the lifecycle of the review. This includes detailed analysis of the comments received during the Reg 14 process, and our response to them. In case where regulatory bodies' requests have somewhat differed, we have known an approach which is laid out in the consultation statement. The examiner will ultimately decide what is acceptable during the examination process.

We are confident that the plan represents the wishes of the community to the best of our ability within the planning framework.

mend that the Parish Council progress the plan to SODC for subsequent stages of the

The Regulation 14 process is outlined below in Appendix A, and in detail in the Consultation Report which will be submitted to SODC.

Our treasure processed a successful request to close out a grant in October. A third, final round of funding was applied for and received in November/December 2004. The Clerk is continuing to manage funds, under the direction of Pocunciliar caria in No Preasurer. The current grant funds have been allocated during this period a consultancy invoice by Bluestone for £3,005.60 was paid.

There is £700 allocated for printing copies of the NP, Design Code and Character Appraisal, following completion of the NP process.

A PC representative is investigating Locality funding, should an allocation process be explored in the


Account Summary:

W&5 Grant Applications Financial Tracker - DASHBOARD						
FY24	Revenue	Pending	Expenditure	Comment		
Closed Grant	£4,366.13	00.00	£4,366.13	Closed January 2024 NPG-13414		
FY25						
Closed Grant - August 2024	£9,923.00	£0.00	£9,923.00	Closed November 4th 2024 NPG-13882		
Open Grant - November 2024	£3,705.60	(0.00		NPG-14241		
Final WSRNP Copy printing		£700.00		Printing Budget for final NP printing		
Consultancy			€3,005.60	Invoices paid		
	£17,994.73	£700.00	£17,294,73			

7. Next Steps

There is some question as to whether the neighbourhood plan review process will result in modifications that would sit in Option 2 - regulatory consultations and examination but no referendum. Developers responding to the Regulation 14 consultation call for one. A referendum would take an additional 4 weeks, minimum, to 'make' the plan.

This decision will be made by the examiner after the next public consultation



5.2.2 Figures referenced in 5.2 Record of Community Involvement

Figure 1 Below – Invitation to all residents to help

From: warboroughandshilling fordcommunity@googlegroups.com on behalf of

Warborough Shilling ford Neighbourhood Plan <no.reply.wandsplan@gmail.com>

Sent: 10 January 2023 07:08

To: warboroughandshilling fordcommunity@googlegroups.com

Subject: {W&S Community} Can you help?

Dear Villagers,

Your Village needs YOU

What is needed

Our Warborough & Shillingford Neighbourhood Plan is almost 5 years old. It's planning laws guide development in our parish. As many of you may know, it is a prudent time to review it, to ensure it is up to date and therefore can be fully effective in local planning decisions.

Original team members are willing to continue for the review, but we need new members of the community to fill important roles within the project team.

Why it's important

The plan reflects what is important to residents and was put together by a team of local volunteers following guidance from the local authority and industry professionals. Having a variety of perspectives is important to ensure that the team is reflective of the community itself, and having the experienced crew onboard will help get us up and running efficiently.

Can you help?

You don't have to be a planning expert to be involved!

To help answer questions about what the project may entail, original NP team members will be available at St Laurence Hall, **Friday January 27, 11:30am-1pm**. Please drop in during this time and we'd be happy to talk you through our experiences...

And if there are those who would be able to help with teas and cake for the meeting, please get in touch!

Background reading

Much of the documentation around the Warborough & Shillingford NP is on SODC's website, and we'd encourage you to read the Plan, and perhaps also the Consultation Statement, which shows how the plan was developed.

Next Steps

We hope as many of you as possible will stop by and say hi on Jan 27th. If you would like to help, but can't make this time, please email us at wandsplan2023@googlegroups.com and we will be in touch.

There are lots of opportunity for all levels of involvement. Please do consider whether this would be an opportunity for you to help your community.

Kind regards from

The Warborough & Shillingford Neighbourhood Plan Steering Group

--

PLEASE "reply" to the author of this email - DO NOT "REPLY TO ALL"

To send a new email to the Community use warboroughandshillingfordcommunity@googlegroups.com

 $To \, contact \, the \, moderator \, of \, the \, list \, (Liz \, Eaton \, - \, on \, behalf \, of \, Warborough \, and \, Shilling ford \, Society), \, send \, an \, email \, to \, warborough \, and \, shilling ford \, @gmail.com$

1

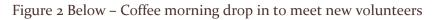




Figure 3 Below - Follow-up to attendees interested in joining re: meeting & agenda

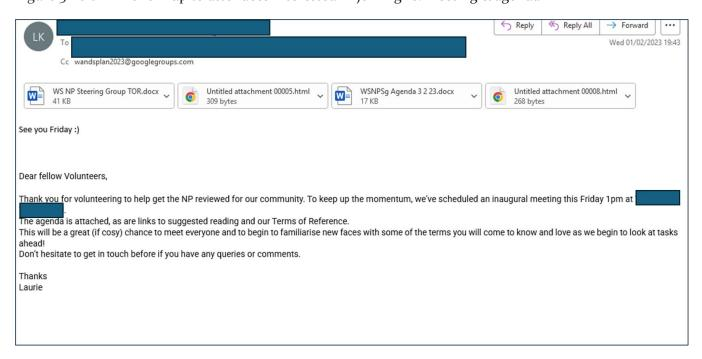


Figure 4 Below – Article added to the NP area on the PC website to promote the Review Workshop

Date: 1 March 2023 at 20:02:13 GMT

To: Warborough Parish Council <clerk@ws-pc.org.uk>

Cc: wandsplan2023@googlegroups.com Subject: Content for the NP page, please

Hi Bryony

Please can you add this text to the NP page (at the top, above the generic text that we agreed last time), and then delete it on Mar 11 after the event (leaving the generic text)

Thanks so much,

Laurie

Residents are invited!

The WSNP was implemented in 2018. Planning laws have changed since then, our villages have changed - a bit — and perhaps our priorities have changed, too. We are beginning a review process to ensure that our Neighbourhood Plan (NP) is aligned with the latest changes, and therefore is as strong as possible for consideration within the planning decision-making framework.

Our community vision is "To preserve and enhance the look and feel of our villages, our community spirit and our countryside whilst supporting our identified housing and community needs".

If you recall, this vision led into objectives around Village Character, Housing, Community Assets, Services & Facilities, and Economy & Tourism. Our 10 NP policies were designed to support those objectives, wherever planning laws at that time allowed.

Our first community event will be a recap and a workshop, where we will review the progress made and ask residents to consider and provide feedback on our objectives, underlying policies and community priorities, and perhaps add new ones too. This will help scope the work that the team have to do, and areas to focus on.

Friday 10 March 6-8pm

Greet Hall

We aim to have a wide cross section of the community participate, so please RSVP to:

1

Figure 5 Below – Review Workshop Poster



Figure 6 Below – Review Workshop Poster



Figure 7 Below – Review Workshop Poster



Figure 8 Below – Review Workshop Poster



Figure 9 Below – Website Magazine Article

Warborough & Shillingford Neighbourhood Plan (WSNP) Review Workshop



The WSNP was implemented in 2018. Planning laws have changed since then; our villages have changed - a bit – and perhaps our priorities have changed or widened, too. We are beginning a review process to ensure that our Neighbourhood Plan (NP) is aligned with the latest changes, and therefore is as strong as possible for consideration within the planning decision-making framework.

Our community vision is "To preserve and enhance the look and feel of our villages, our community spirit and our countryside whilst supporting our identified housing and community needs".

If you recall, this vision led into objectives around Village Character, Housing, Community Assets, Services & Facilities, and Economy & Tourism. Our 10 NP policies were designed to support those objectives, wherever planning laws at that time allowed.

Our first community event will be a recap and a workshop, where we will review the progress made and ask residents to consider our objectives, underlying policies and community priorities, and perhaps add new ones too. This will help scope the work that the team have to do, and areas to focus on.

Friday 10 March 6-8pm Greet Hall

We aim to have a wide cross section of the community join in,

so please rsvp to: wandsplan2023@googlegroups.com

Figure 10 Below - Review Workshop - Agenda and Scoping Slides




Figure 11 Below – Thank you note to villages for attending the Review and Scoping Workshop

Sent: 12 March 2023 19:43

To: warboroughandshilling fordcommunity@googlegroups.com

Cc: wandsplan2023@googlegroups.com

Subject: [wandsplan2023] Neighbourhood Plan Workshop - A Huge Thank You 💗

Dear Neighbours,



Thank you to the fantastic group that joined the Neighbourhood Plan Steering Group in the Greet Hall on Friday evening to kick off the NP review with the scoping workshop.

There was good representation from across the parish and the ideas and postit notes were flying with excellent and thoughtful suggestions about the areas that should be focussed on during the review.

For those unable to attend, please be assured that there will be other opportunities for you to participate in consultation events as we progress through the review. We look forward to analysing all the input we've received and options available, to then share next steps over the coming weeks.

As usual these will be discussed at Parish Council meetings, on the village email, in the Parish Magazine and invitations to events will also appear in Parish Notice boards, so please do stay tuned...

If there are any questions, don't hesitate to contact members of the group on wandsplan2023@googlegroups.com

Kind regards and sincere thanks once again from The NP Steering Group

__

You received this message because you are subscribed to the Google Groups "wandsplan2023" group.

To unsubscribe from this group and stop receiving emails from it, send an email to wandsplan 2023 + unsubscribe@googlegroups.com.

To view this discussion on the web visit

https://groups.google.com/d/msgid/wandsplan2023/DB8P193MB07114BB5AEEA8CA5D44873F18DB89%40DB8P193MB0711.EURP193.PROD.OUTLOOK.COM.

Figure 12 Below – Review Workship – Scoping output analysed for inclusion in the Parish Council Stage Gate report

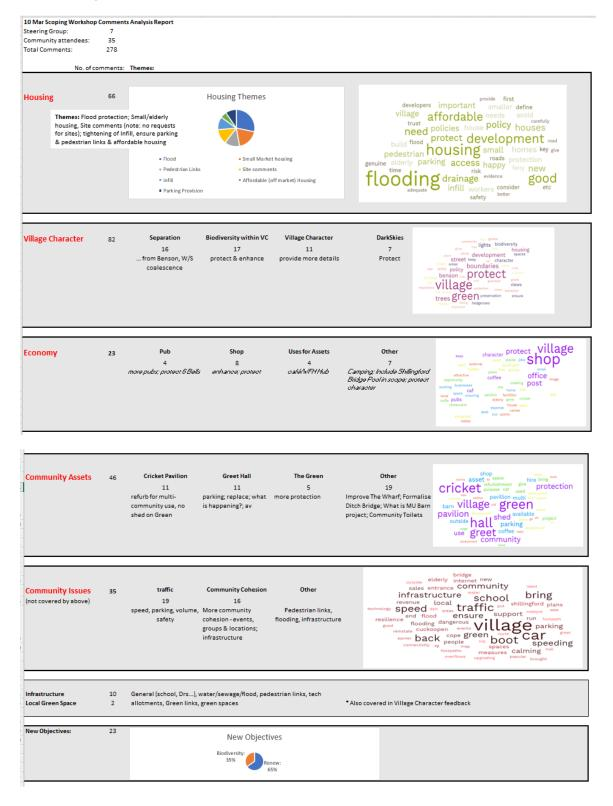


Figure 13 Below - Parish Magazine Article April 2023



Thank you to the fantastic group that joined the Neighbourhood Plan Steering Group in the Greet Hall in March to kick off the NP review with the scoping workshop. There was good representation from across the parish and the ideas and post its were flying—with excellent and thoughtful suggestions about the areas that we should focus on this time round.

For those unable to attend, please be assured that there will be other opportunities for you to participate in consultation events as we progress through the review. We look forward to analysing all the input we've received and options available, to share next steps over the coming weeks. As usual these will be discussed at Parish Council meetings, on the village email, in the Parish Magazine and invitations to events will also appear in Parish Notice boards, so stay tuned...

If there are any questions, don't hesitate to contact members of the group on wandsplan2023@googlegroups.com
Kind regards from

The NP Steering Group

Figure 14 Below - Parish Magazine Article June 2023

Neighbourhood Plan Update

The NP team have been mulling over our previous plan, village input from the scoping event earlier this year and changes in the planning environment since the plan was delivered in 2018. Our next step will be to distribute a community questionnaire to every household. As soon as funding becomes available, we will be able to progress this.

It is important that as many households as possible complete the questionnaire – it's your opportunity to provide your input to the next iteration of the plan – which is vital to help us influence the way development happens in our villages.

Please look out for more information in the coming months and please do make every effort to take the time and respond.

Figure 15 Below - Parish Magazine Article September 2023 promoting the October Strategic Review Public Meeting



Dear Villagers,

On Wednesday 18thOctober 7pm Greet Hall, the Neighbourhood Planning Steering

Committee need your input to help determine the direction of key elements for the next stage of the critical review of our Neighbourhood Plan (NP) which helps us influence development in our villages.

Following the tremendous success and results of Scoping Workshop held earlier this year, we need to now need your support to steer the direction of the NP.

What has changed since 2018:

- . Our Neighbourhood Plan is Syrs old and needs a review to maintain its strength
 - · Government proposals to improve NP protection have been delayed
- . SODC has lost recent appeals based on their 5 Year land supply, but are still defending it
- OCC have refused to support a key infrastructure project on which SODC's 5 Year Land Supply, and key elements of planning protection, relies
 - The legal environment has changed since 2018 and we want to capitalise on it

What hasn't changed:

- . The planning landscape remains a constantly shifting environment
 - · Neighbourhood Plans must be demonstrably community led!

During this workshop, there will be an informative presentation, offering an easily consumed update on the current position, along with opportunities for you to provide crucial input to help inform the next iteration of our NP.

This is an important opportunity to provide input to help us influence the way development happens in our villages.

Open to residents.

We'd be very grateful if ou could rsvp to wandsplan2023@googlegroups.com, to help us manage materials.

Please mark the date in your diaries now and join us

on Wednesday 18th October in the Greet Hall for 19:00.

Figure 16 Below – Email to villagers via the community group promoting the Strategic Review on 18 October 2023

Dear Villagers,

On Wednesday 18" October 7pm Greet Hall, the Neighbourhood Planning Steering Committee need your input to help determine the direction of key elements for the next stage of the critical review of our Neighbourhood Plan (NP) which helps us influence development in our villages.

Following the tremendous success and results of Scoping Workshop held earlier this year, we need to now need your support to steer the direction of the NP.

What has changed since 2018:

- Our Neighbourhood Plan is 5yrs old and needs a review to maintain its strength
- Government proposals to improve NP protection have been delayed
- SODC has lost recent appeals based on their 5 Year land supply, but are still defending it
- OCC have refused to support a key infrastructure project on which SODC's 5 Year Land Supply, and key elements of planning protection, relies
- The legal environment has changed since 2018 and we want to capitalise on it.

What hasn't changed:

- The planning landscape remains a constantly shifting environment
- Neighbourhood Plans must be demonstrably community led!

During this workshop, there will be an informative presentation, offering an easily consumed update on the current position, along with opportunities for you to provide crucial input to help inform the next iteration of our NP.

This is an important opportunity to provide input to help us influence the way development happens in our villages.

Open to residents.

We'd be very grateful if you could RSVP to wandsplan2023@googlegroups.com, to help us manage materials.

Figure 17 Below – Parish Magazine Article October 2023 reminding villagers about the Strategic Review on 18 October 2023

Neighbourhood Planning

Dear Villagers...

On Wednesday 18th October 7pm Greet Hall, the Neighbourhood Planning Steering Committee need your input to help determine the direction of key elements for the next stage of the critical review of our Neighbourhood Plan (NP) which helps us influence development in our villages.

Following the tremendous success and results of Scoping Workshop held earlier this year, we need to now need your support to steer the direction of the NP.

What has changed since 2018:

- Our Neighbourhood Plan is 5yrs old and needs a review to maintain its strength
- · Government proposals to improve NP protection have been delayed
- SODC has lost recent appeals based on their 5 Year land supply, but are still defending it
- OCC have refused to support a key infrastructure project on which SODC's 5 Year Land Supply, and key elements of planning protection, relies
- The legal environment has changed since 2018 and we want to capitalise on it

What hasn't changed:

- The planning landscape remains a constantly shifting environment
- Neighbourhood Plans must be demonstrably community led!

During this workshop, there will be an informative presentation, offering an easily consumed update on the current position, along with opportunities for you to provide crucial input to help inform the next iteration of our NP. This is an important opportunity to provide input to help us influence the way development happens in our villages.

Open to residents.

We'd be very grateful if you could rsvp to wandsplan2023@google-groups.com, to help us manage materials. Please mark the date in your diaries now and join us on Weds 18th October in the Greet Hall for 19:00.

Figure 18 Below – Reminder email to villagers promoting the Strategic Workshop on 18.10.23

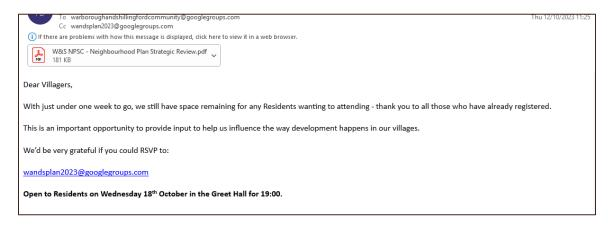


Figure 19 Below – Strategic Review Workshop Feedback Worksheet as used by the attendees on 18 October 2023

	Your Postcode:			
		Your Postcode:		
	Warborough & Shillingford Neighbourhood Plan Steering Group			
	Community Steering Feedback Oct 2023	From Hammer Lane, middle 1 2 3	4	5
	Community Steering Feedback Oct 2023		4	5
		Views to the Chilterns	-	Ť
1.	Village Character – Protect & Enhance		4	5
	Our 2018 NP includes a policy to ensure new development will: enhance our sense of place, community,	From Shillingford Roundabout 1 2 3	4	5
	and local identity, protect the greenbelt, offer high quality of design, minimise impact on views and		4	5
	protects aesthetic beauty. Our NP Review scoping event in March indicates that protection and		4	5
	enhancement should be our focus.	From footpaths east of the Green 1 2 3 Important Inward views & Street Views	4	5
			4	5
	1.1 Design		4	5
	Disagree Agree		4	5
г	Strongly Strongly I support the development of a Design Code 1 2 3 4 5	Into the Six Bells from the Green South 1 2 3	4	5
L	I support the development of a design code 1 2 3 4 5		4	5
		Views of the Rod Eyot (green space in front of the Greet Hall) 1 2 3	4	5
ſ	Comments:		\rightarrow	\perp
		Important Outward views The rolling countryside as you exit Warborough north on the a329 1 2 3	_	5
		The rolling countryside as you exit warborough north on the aszer 1 2 3	-	-1-1
L		Others: 1 2 3	4	5
		1 2 3		5
	1.2 Views:	1 2 3		5
	Views are part of our villages' character. To help us identify areas to work on, please indicate how you	1 2 3		5
	agree with the statements below:	1 2 3	4	5
	ogree war the statements below.			
	Disagree Agree	1.3 Green Spaces & Distinctiveness of Settlements		
	Strongly Strongly	Currently The Green, Rod Eyot, Allotments, The Wharf & Plough Field have been identified	d in the 1	NP
ŀ	Rural views help define to our village character 1 2 3 4 5	2018 as green spaces important to our community.		
ŀ	Rural views are valuable to our community 1 2 3 4 5 Inward views to our settlements from surrounding countryside are 1 2 3 4 5	Disagree	Agree	
-	Inward views to our settlements from surrounding countryside are 1 2 3 4 5 important		Strongly	,
ŀ	It is important to avoid merging with neighbouring settlements 1 2 3 4 5		4 5	•
ŀ	It is important to avoid merging with neighbouring settlements 1 2 3 4 5		4 5	
L	is a important to retain distinctiveness of our settlements	Are there other important Green Spaces (and indicate why beauty, historic		
		significance, recreational value, tranquillity, or richness of wildlife?)		
	Comments:			
L				
		446		
	Our 2018 NP identified Key Community Views_ Please indicate their importance:	1.4Opportunities for Improvement		
	The state of the s	Please suggest any opportunities to improve the character of the community.		
÷	Not Very			
4	Views to the Clumps			
ŀ	Footpath from footpaths near Benson 1 2 3 4 5			
ŀ	From Shillingford Roundabout 1 2 3 4 5			
H	From Lagoon / Lagoon footpaths 1 2 3 4 5			
ŀ	From Hammer Lane, Greet Hall End 1 2 3 4 5			

Assets Service & Facilities		2. Environmental – Prot	ect & Enhance	
		2.1 Biodiversity		
Policy C1- Community Infrastructure		I support introduction of biodi	- February February	Disagree Agree Strongly Strongly 1 2 3 4 5
A. The provision of new community facilities will be supported. B. Development proposals that will result in either the loss of or significant harm to a Common Facility as defined in Table 2: Community Facilities will not be supported, unless it can cludemonstrated that the operation of the asset, or the ongoing delivery of the community the asset, is no longer financially viable.	nunity early be value of	Comments and/ or email address if you		1125415
Policy C2-Improvements to Community Assets		2.2 Sustainability & Ren	newable Energy	Disagree Agree
Proposals for the extension, adaptation or redevelopment of the community facilities identified (Community Facilities) will be supported, provided the resulting improved facilities are appropria design terms and will not unacceptably impact the amenities of adjoining residential properties.	in Table 2 tte in	I support enhancing sustainab I support net zero requiremen I support alternative energy so Comments:	ility and renewable energy policies ts for new buildings lutions for existing buildings	Strongly Strongly 1 2 3 4 5 1 2 3 4 5 1 2 3 4 5
4.1 Infrastructure				
Strongly	Agree strongly 1 5	2.3 Flooding		Disagree Agree Strongly Strongly
Tennis courts 1 2 3 4	4 5	I support policies to protect th	e community against flooding	1 2 3 4 5
Allotments	4 5	Camments and historic flooding antic	lotes:	
		3. Housing 3.1 Where would you like	new houses to go?	Disagree Agree
	Your Postcode:	Vacan	t or derelict buildings	Strongly Strongly
4.2 Are there any changes you'd like explored in our Con			erviced accommodation	1 2 3 4 5 1 2 3 4 5 1 2 3 4 5
Comments: Other:			applicable sites in WS?) reen fields	1 2 3 4 5
	policy and design code specifications	Disagree Agree Strongly Strongly 1 2 3 4 5		
Other infill policy comments:				
	isting affordable housing in the 2018 I	NP.		
3.4 Any other housing po	olicy feedback			
Comments on Hausing Policies				

Figure 20 Below - Strategic Review Presentation as used on 18 October 2023




Figure 21 Below – Thank you note email to the villagers for their inputs during the Strategic Review Workshop on 18 October 2023

From: Warborough Shillingford Neighbourhood Plan <no.reply.wandsplan@gmail.com>

Date: Tue, 24 Oct 2023 at 13:53

Subject: {W&S Community} NP Village Event - THANK YOU!

To: warboroughands.hillingfordcommunity@googlegroups.com>

Cc: <wandspplan2023@googlegroups.com>

Dear Residents-

Thank you to everyone who joined us on a wet Wednesday to help steer the next steps of the review of our Neighbourhood Plan.

We were 48 in total – including our District Councillor and one non-resident.



It was lovely to see familiar and new faces – we hope that everyone found it informative and useful, especially the presentation from industry experts at CFO on the planning landscape we face. With that important context setting, we certainly appreciated the excellent questions, and the feedback provided which we are working to summarise and distil as we plan our next steps. For those who were unable to attend, there will be other opportunities to provide your feedback as the review progresses.

We provide updates on this community email and in the Parish Magazine – we also feature in a regular slot at the monthly Parish Council meeting. Minutes of our meetings are published on the Parish Council website https://www.ws-pc.org.uk/neighbourhood-plan/ and we're available via wandsplan2023@googlegroups.com.

Figure 22 Below - Inputs received, with analysis, from residents as recorded on the

Number		Sub-categor	Comments	
1.1	Design		Vitality Important	8
			Difficult to ensure not too restrictive, need to allow variation	6
			Needs to reflect changes in the village and relevant to position	2
			Who makes the code?	2
			Originally a farming village	1
			Any different from the conservation area appraisal	1
			Needs to include all developments	1
			Please include parking	1
			Will help keep design local	1
			Suggestions for code	1
1.2	Views		Merging villages prevention very important	6
			Perfect - Ensure no change	3
			Views are part of this village's character	2
			Inward views are also important (looking back in)	2
			Wittenham Clumps is an iconic view	1
			Chilterns important	1
			Views are identified in the village conservation plan	1
			No street lights	1
		Other Views	Shillingford towards lagoon & Dorchester Abbey	4
			Millenium footpath north	3
			Derricks farm and behind Ladybrook Copse	2
			Thames path to Shillingford Bridge	2
			River Thames from Wharf Road	1
			Woods from Green North into village	1
			Fields connecting with Dorchester	1
			Jubilee field outwards	1
			Bridleway from Ladybrook Copse towards pig farm	1
			Views of the Thames from roads	1
			To Wittenham Clumps	1
			Church & St. Laurence Hall	1
			View to the Chilterns from Green obstructed by allotment hed	1
			Court Farm lane to Chilterns	1
			Newington from A329	1
			Ladybrook Copse to village	1

feedback forms at the Strategic Review Workshop 18.10.23 represented in PC Stage Gate

4.1 rastructure	Other Assets	Parking area off Six Acres	13
		Six Acres meadow	9
		Phone box library	7
		Sports Pavilion	5
		Footpaths and Bridleways	4
		Village benches	3
		War Memorial	3
		The Green	3
		Pub	3
		Green car park	2
		Copse by Tennis Courts	2
		Church and Cemetery	2
		Forest School area	2
		Footbridge opposite Oatlands	2
		Bathing place	2
		Golden Plough by Plough Field	2
		Water pump on Rod Eyot	1
		Greet Hall	1
		Green adjacent to phone box	1
		Playground and climbing trees	1
		Nest boxes	1
		Hammer Lane old play area should be planted with trees	1
	Changes	Extend green assets to include any verges	2
		Itemise wildlife areas - Lagoon, bathing place, Six Acres meado	1
		Funds from Community Infrastructure denied to Church	1
		Protect Pub and Village Shop	1
		Inviting nature walk	1
		Archery on the Green	1
		Community power	1
		Stewardship of assets	1
		Parking provision for assets	1
		Extension and linking of footpaths and bridleways, E.g. Orchard	1
		Rename the Cricket Pavilion to Sports Pavilion	1
		More sports like netball, walking football	1
		Café in the Pavilion	1

report

1.3 Green Spaces

Bathing place	5
Warwick Spinney	3
Line of Poplar Trees	3
Verges on Green - North and South Roads	2
Copse(s) at Tennis Courts	2
Lagoon	2
Fields behind shop because of views	2
Wooded area back of Old Vicarage & Houses Green North	2
Line of trees above Cuckoo Penn Paddock & wood beyond	2
Churchyard	1
Shillingford Bridge	1
Area adjacent to Shillingford Bridge - Inlet birds nesting & histo	1
Field opposite to Cloud Cottage - Home to 3 deer	1
Area in front of the Six Bells	1
Wood on Green North side	1
Green North to Ladybrook Copse	1
Footpath along the River to Benson	1
River bank at Ferry Point	1
Whitehead Plot	1
Fields between Warborough and Benson (too big?)	1
Ladybrook Copse	1
Jubilee field	1

3.2	Infill	Size limited to 1 or 2 houses maximum on road frontage	7
		Definition tightened - Very important	6
		No backfill (back gardens)	2
		No infill permitted	2
		No infill permitted	1
		Better than Green Field	1
		Agree with allocating infill sites	1
		Use the NPPF policies as a reference	1
		Should not include the demolition of 1 dwelling to build more	1
3.3 Prote	ection	Not in favour of any sufficient developments (greater than 3 ho	1
		Ferry House development should be supported	1
		Derelict/unused buildings need to be developed in village chai	1
		Do not support small site allocation as this will only encourage	1
		Protect - Examples include Ferry House, old pig unit, St Laurence	1
		Protect against aggressive building at Ferry House	1
		Discourage 2nd homes	1
3.4 sing	Policy	Need for smaller homes so family homes can be released	2
		Welsh Assembly introduced 300% council tax premium for emp	1
		Ferry House	1
		Quota has been filled with the development of Six Acres	1
		Plastic windows and concrete walls in St. Laurence Hall not in v	1
		Redevelopment of Ferry house should be kept within original t	1

1.2	Views		Merging villages prevention very important	6					
П			Perfect - Ensure no change	3					
			Views are part of this village's character	2					
			Inward views are also important (looking back in)	2		2.3	Flooding	Existing drainage channels are ineffective and often blocked	Н
L			Wittenham Clumps is an iconic view	1	•			Great concern due to experience of flooding No development on flood plains	Н
			Chilterns important	1	-			Bad drainage at the North end of Warborough	Н
			Views are identified in the village conservation plan	-	-			Climate change is increasing the risk	۰
			No street lights	-	-			Sewer improvements are needed	r
				1				Outdated regulations, e.g. of floods	г
		Other Views	Shillingford towards lagoon & Dorchester Abbey	4				Large field east of the Green (beyond allotments)	Г
			Millenium footpath north	3				500 yards north from Greet Hall on A329, drainage overflow	Г
			Derricks farm and behind Ladybrook Copse	2				Green North/St. Laurence Hall	Ε
			Thames path to Shillingford Bridge	2				Pinch point near the Church	Ĺ
			River Thames from Wharf Road	1	•			Ditch and pipe 70 Thame Road	Ĺ
			Woods from Green North into village	1	-			Opposite Rad Eyot	Ĺ
				-	-			Outside the Shop	Ĺ
			Fields connecting with Dorchester	1				Outbuilding 96 Thame Road	L
			Jubilee field outwards	1				Outside Greet Hall / 173 Thame Road	L
			Bridleway from Ladybrook Copse towards pig farm	1				Footpaths	Ĺ
			Views of the Thames from roads	1				OX107HF - Patio, garage and garden	Ļ
			To Wittenham Clumps	1	_	3.1	Housing	OX107ER - Sandbag issue due to River surges No new housing	H
			Church & St. Laurence Hall	1	-	3.1	Housing	Same footprint - No expansion (Ferry House provided as an ex-	Н
			View to the Chilterns from Green obstructed by allotment hed	1	-			Leave existing houses as they are - Ruined by extensions	۲
			Court Farm lane to Chilterns	-				Not on Plough Field	r
			COULT OF THE COURT	1				Renovation, not new houses	r
			Newington from A329	1				Not between roundabout and the back of Court Drive	r
			Ladybrook Copse to village	1				Single dwelling site unless renovation	Г
			Green and red trees along Shillingford Road	1				Small houses only	Г
			Views from the Thames (i.e. from being on the river)	1	_				
			Thames path towards Shillingford Court	1					
				-	-				

.4 Opps for Improvement	Ferry House Estate	2
	Farmyard as you head North out of Warborough	5
	Concern over increasing levels of traffic - Urgent need for the s	4
	Plant a row of trees by path to the lagoon	2
	Pig farm buildings and old styles	2
	Shed in Warborough Road in front of the building line	1
	Litter provision around The Shambles	1
	Prevent further encroachment of areas in front of the Six Bells	1
	More benches on footpaths and walkways	1
	Wildlife surveys and environment protection/education	1
	Spooky House	1
	Footpath in the Churchyard - Restore to original width	1
	Reroute Thames Path so its actually along the Thames	1
	Better pavements, kept clear	1
.1 Biodiversity	Bats	- 1
	Deer on land leading to River Gainsborough Estate	1
	Indigenous not generic e.g. English Oak not Holm Oak	1
	Protection of River bank	- 1
	School use of the wildlife area	1
	More trees	- 1
	Use camera traps to record numbers	- 1
.2 Sustainability	Rainwater storage	
	Consider impact of alternative energy sources, e.g. visual and r	
	Listed building limitation considerations	3
	Sympathetic sighting of solar panels	3
	Grey water policy	- 2
	Longer term effects & costs - There is insufficient data to base	- 2
	NP is not the place to add policies on energy solutions for exist	- 2
	Make this a condition of builds	- 2
	Grants?	1
	Noise?	1
	Not supported due to detrimental effects on village character	- 1
	Not always possible	1

Figure 23 Below – Bluestone Hosted Warborough and Shillingford Walking Workshop - Invitation

Dear Villagers,

At our recent Neighbourhood Plan event, when we asked if the community would support the development of a Design Code, there was a resounding YES!.

We are delighted to now be working with professionals from Bluestone Planning, who have worked successfully with other parishes to develop their guides that describe 'what good looks like' locally. This guide is then used to help guide future developments, for both those developing and those making the decision about planning applications. (Here is an example of one [Sharon recommended])

We are planning to survey our local areas, and all villagers are welcome to join us on a Walking Workshop on Wednesday 29 November (with 6 or 11 Dec as back up dates in case of inclement weather — watch the village email as we will have to make the call the night before...) There will be both a morning and an afternoon session: 9:15 meet near the 6 Bells, and 1:30 meet near the top of Wharf Road. The plan will be to provide you with a worksheet so that you can make notes as we walk which will be shared with the Design Code team. You only need to ioin one of the sessions.

If you're unable to come, there will be other opportunities to provide your input – more on this nearer the time.

If there are any questions, don't hesitate to ask the team wandsplan2023@googlegroups.com

We look forward to seeing you and fingers crossed for fair weather!

Kind regards from the Neighbourhood Plan Steering group

Figure 24 Below – Handout provided to the residents who joined the Bluestone Hosted Warborough and Shillingford Walking Workshop

WARBOROUGH

Elements to Assess in the Area on a Walking Tour

The community should where possible, think about and collect the following information as they travel around the Parish

Important trees and hedgerows (including groups and individual trees)

We have a list from SODC of all Tree Preservation Orders (TPOs).

This will be made available for the community to see.

When assessing trees not already protected, consider the following in your assessment.

Try to map out where each of these are located. You can use Parish Online to record them or create your own Google Maps

 $\frac{https://support.google.com/mymaps/answer/3024454?hl=en&co=GENIE.Platform%3DDesktop\#:~:text=On%20your%20computer%2C%20sign%20in,map%20a%20name%20and%20description.} \\$

Tree Assessment

Size and age: Larger and older trees and hedgerows are generally considered to be more valuable than smaller and younger ones.

Condition: Trees and hedgerows in good condition are more likely to be considered for inclusion in a neighbourhood plan policy

Rarity: Trees and hedgerows of rare or unusual species are more likely to be considered for inclusion in a neighbourhood plan policy.

Location: Trees and hedgerows located in prominent or sensitive locations, such as in parks, gardens, or along public footpaths, are more likely to be considered for inclusion in a neighbourhood plan policy.

Biodiversity and environmental value: Trees and hedgerows provide important habitat for wildlife and can help to improve air quality and reduce noise pollution. Trees and hedgerows with high biodiversity and environmental value are more likely to be considered for inclusion in a neighbourhood plan policy.

Community value: Trees and hedgerows that are valued by the local community are more likely to be considered for inclusion in a neighbourhood plan policy. This could be because they provide shade and shelter, or because they are important for local traditions or practices.

What Policies Could be Included as a Result?

Policies to prevent the removal of trees and hedgerows. This could include policies to designate trees and hedgerows as protected trees or hedgerows, or to require developers to obtain permission from the local authority before removing trees or hedgerows.

WARBOROUGH

Policies to plant new trees and hedgerows. This could include policies to set targets for the number of new trees or hedgerows to be planted each year, or to provide incentives for landowners to plant trees and hedgerows.

Policies to improve the management of trees and hedgerows. This could include policies to require landowners to maintain trees and hedgerows in good condition for a set period, or to provide incentives for landowners to manage their trees and hedgerows.

Policies to promote awareness of the value of trees and hedgerows. This could include policies to educate the public about the benefits of trees and hedgerows, or to support community groups that are working to protect and enhance trees and hedgerows.

Important Views

The following are considerations for assessing an important view for inclusion in a Neighbourhood

- The location of the view Is the view located in a sensitive landscape (by this we mean a designated landscape such as Area of Outstanding Natural Beauty, Valued Landscape, Green Belt etc?
- Is it visible for a large number of people is it hidden away or can it be easily seen by the
- The quality of the view Is the view considered scenic and above average compared to the surrounding landscape?
- Does it have a unique or distinctive character?
- The importance of the view to the local community Is the view valued by the local community?
- Is it used for recreation or leisure activities?
- What would be the potential impact of development on the view?
- Would development obscure or degrade the view?
- Would it introduce new elements that are incompatible with the character of the view?

You will need to take photos of each view and note the location and direction of the view.

Below are the Landscape and Visual Impact Assessment Guidelines could be used to assess an important view for inclusion in a Neighbourhood Plan:

Step 1: Identify the important view.

The important view is a view of a historic castle from a nearby village. The castle is a prominent feature in the landscape and is of significant cultural importance to the local community.

Step 2: Identify the visual receptors.

The visual receptors for the view include residents of the village, visitors to the area, and users of the footpath that runs past the castle.

WARBOROUGH

Step 3: Identify the characteristics of the view that make it important.

The scenic quality of the view is important, as is the historical significance of the castle. The view is also important to the local community because it is a familiar and well-loved landmark.

Step 4: Assess the potential impact of development on the view.

A proposed development would obscure the view of the castle from some parts of the village. The development would also introduce new elements into the landscape that are incompatible with the character of the view

Step 5: Determine whether the impact of development on the view is significant.

The impact of development on the view is considered to be significant. The development would obscure or degrade the view for a significant number of visual receptors and would introduce new elements that are incompatible with the character of the view.

Based on this assessment, the important view would be considered to be a suitable asset for inclusion in a Neighbourhood Plan. By designating the view as a protected asset, the Neighbourhood Plan could help to ensure that it is protected from development.

Potential Local Green Spaces (LGS)

Does the green space meet the National Planning Policy Framework (NPPF) criteria?

The NPPF states that local green spaces should be:

- In reasonably close proximity to the community they serve;
- Demonstrably special to a local community; and
- hold a particular local significance.

- Beauty; or
 historic significance; or
- recreational value (including as a playing field); or
- tranquillity; or richness of its wildlife; and
- not be an extensive tract of land.

You will need to take photos of each potential LGS

Is the green space valued by the local community?

You can gather evidence of this through surveys, public consultations, and community engagement activities. You can also consider the following

- How often is the green space used by the community?
 What activities do people use the green space for?

WARBOROUGH

- What are the benefits of the green space to the community?
- Is the green space under threat of development?

If the green space is not already protected by another designation, then it is important to assess whether it is at risk of development. You can do this by considering the following factors:

- Is the green space located in an area that is under pressure for development?
- Are there any planning applications for development on or near the green space?

 Are there any known plans for development in the area that could impact the green space?
- If the green space meets all of the above criteria, then you may want to consider nominating it for inclusion in your Neighbourhood Plan.

Once you have these, you can send them over to us for inclusion in our LGS Matrix to assess their suitability further. By designating the space as a LGS, the Neighbourhood Plan could help to ensure that it is protected from development.

This work will add to that already undertaken by Bluestone Planning.

Locally Important Buildings or Designated Heritage Assets (NDHAs) -

A building, monument, site, place, area or landscape identified by the Steering Group, working group, community or independent consultants can be proposed as a NDHA.

It should comprise one of the following:

- . Local interest buildings: These are buildings that are of local importance because of their architectural or historical interest, or because of their association with local people or events.
- Archaeological assets: These include archaeological sites, such as ancient settlements, burial grounds and industrial remains
- Historic landscapes: These are areas of land that have been shaped by human activity over time, and may include features such as field systems, parkland and woodland
- Local traditions and practices: These include intangible aspects of heritage, such as folk customs and traditional crafts

You will need to take photos of each NDHA

In more detail - you will want to assess:

Architectural significance:

- Does the building have architectural merit?
- Is it well-designed and well-constructed?
- · Does it have distinctive features or details?

Historic significance:

- Is the building associated with any important historical events or people?
- . Does it reflect the architectural style or construction techniques of a particular period?

WARBOROUGH

Local significance:

- Is the building valued by the local community?
- Is it a familiar and well-loved landmark?
- Does it have a role in local traditions or practices?

Condition of the building:

- Is the building in good condition?
- Is it well-maintained?

Setting of the building:

- Is the building located in a historic or sensitive setting?
- Would development in the vicinity of the building harm its setting?

- Is the building of a rare or unusual type?
- Are there many other similar buildings in the area?

Some examples of NDHAs:

- A well-preserved Victorian terraced house or locally typical cottage
- A ruined fort
- A prehistoric burial mound
- A traditional village green
- A community festival that has been held for centuries

Such an asset can still be altered, but the protection is to minimise the adverse impact of development on the heritage asset.

Settlement Character

You may wish to take photos and or write some background documents which could be summarised on the following:

- Identifying the most important features of the settlement's built and natural environment.
- Assessing the quality and condition of the settlement's-built environment.
- Understanding the settlement's social and cultural characteristics.
- Identifying the settlement's unique and distinctive features.
- Look at the existing Conservation Area and see if current boundaries are appropriate. If you
 want to change these you will need to contact SODC and set out why.

WARBOROUGH

- Promote the development of new buildings that are compatible with the settlement's
- character.

 Aid in a new Conservation Area Appraisal

 Support the use of traditional building materials and construction techniques.

 Encourage the retention of community facilities and services.

This work will add to that already undertaken by Bluestone Planning.

Public Rights of Way (PRoW) Assessment

it is important to consider the role of PRoW and how they can be protected and enhanced.

There are a number of ways to assess PRoW for inclusion as evidence in a neighbourhood plan

Identify the PROW in your neighbourhood (you can use Parish Online or https://maps.hants.gov.uk/rightsofwaydefinitivemap/. This includes footpaths, bridleways, and byways.

You will need to take photos of each PRoW, so that they can be included in the assessment

Assess the condition of the PRoW

- Are they well-maintained and easy to use?
 Are there any problems with obstructions or hazards?

Assess the usage of the PRoW

- How many people use the PRoW?
 For what activities are they used?

Assess the importance of the PRoW to the local community

- Do people value the PRoW?
 Do they use them for recreation, exercise, or access to the countryside?
- Identify any threats to the PROW

 - Are there any development proposals that could impact the PRoW?
 Are there any other threats, such as encroachment or neglect?

We could use the work to write:

Policies to improve the condition and accessibility of PROW. This could include policies to widen or surface footpaths, or to remove obstructions from bridleways.

Figure 25 Below – Parish Magazine Article thanking Residents for attending the Strategic Review Workshop 18.10.23

Warbrough & Shillingford Neighbourhood Plan Update

Thank you to those who made it out on a wet October evening to help us steer the next steps of the Neighbourhood Plan. With funding in place at last (a nation-wide delay in funding has hit all NPs), we welcomed our advisors, Community First Oxfordshire, who gave us an update on the latest developments on the national and district planning situation To summarise - we must get on with our NP review as this is the best way to influence local planning decisions. With further context-setting on the night, we appreciated the feedback that attendees gave around Village Character (design, views, local green spaces – all preserving our sense of place), the Environment (addressing biodiversity, sustainable energy and flooding), Housing, as well as Assets and Facilities.

Feedback was consistent with the high level indicators from the March workshop, and with the sentiments expressed by the Steering Group members, based on their review of recent changes in other local NPs and the National Planning Policy Framework. Bearing in mind that we are reviewing our 2018 NP rather than starting from scratch, with support from SODC and our advisors, our proposed next steps include drafting changes to our existing policies and drafting new ones in the case of Biodiversity and Sustainable Energy. This was presented to the Parish Council at their monthly meeting, and agreed.

If our funding requests are successful, the next opportunity foresidents to participate will be in the development of the Design Code - so do watch the notice boards and village emails for updates - especially as the Parish Magazine is not published in January. As usual you can get in touch with the NP Steering group on wandsplan2023@googlegroups.com



Figure 26 Below – Ferry House site visit to meet with the owners of the derelict buildings to discuss village character improvement




Figure 27 Below - Parish Magazine Article February 2024

Neighbourhood Plan Update

A short update from the Neighbourhood Planning Committee given the inevitable slowing down of activities over the festive period. We were delighted with the turnout to the Walking Workshop which was held at the start of December and thank all residents that braved the cold for attending. Supported by our advisors from Bluestone Planning LLP, we collectively gathered evidence for the Village Design Code for inclusion in the next version of the Neighbourhood Plan (NP), to document "what good looks like locally' to help guide future developments for both those developing and those making a decision about planning applications".

The committee continues to work with advisors to prepare the next draft of the NP which will include new polices covering, for example, Village Character, Mitigating Flood Risk in a Climate Emergency, Safeguarding Affordable Housing and Biodiversity – and we will continue to keep you updated.

Figure 28 Below – Parish Magazine Article April 2024 – Call for volunteers to assist with the development of the policy on protecting and enhancing biodiversity

Neighbourhood Plan News The Neighbourhood Plan Committee have been busy revising existing policies and are looking to develop several new ones, including Green Gaps, Local Views, Flooding, Biodiversity and Climate Change & Community Resilience. Evidence is being gathered via a number of sources including a Landscape Character Assessment and Design Code, including mapping. The evidence and policies are being drafted and reviewed with our advisors and the We wanted to draw your attention especially to our Biodiversity focus – something that many in the community have asked for. We have been working closely with the Warborough & Shillingford Nature Group and some committee members were recently involved with the "Wild About" event at Benson on 9th March. This celebration of local nature had over 50 displays on a range of subjects including Local Farmland and wetland bird monitoring, how local farmers make space for wildlife whilst also producing food, and information on local wildlife including otters, bats, hedgehogs, birds, butterflies and moths. There was even a guest appearance by some live owls! A Neighbourhood Plan gives a community the opportunity to introduce planning policies that can help protect and enhance our natural world, and there are copious examples of other NPs in South Oxfordshire that have done this. What we must do is demonstrate our *local* wildlife resources, and we would welcome any local enthusiasts who have evidence, or can help gather evidence, of this aspect of our community – wildlife and their habitats ... Please mail wandsplan2023@googlegroups.com and we will be happy to discuss this further. The NP had a stall at the Freshers' Fair, earlier in the year, an excellent event, which was a great opportunity for the team to catch up with villagers and in particular, to meet so many new ones. Please monitor the village email and village notice board outside the shop for any event details and of course the NP is a regular agenda items at the monthly PC meetings (Greet Hall, 1st Wednesday of every month, 7:30) which is open to all residents.

Figure 29 Below - Parish Magazine Article June 2024




Figure 30 Below - Parish Magazine Article July 2024

Neighborhood Plan Update

Thank you for the feedback on the vision and objectives for the review of the NP which had been discussed at May's Parish Council meeting and published online; no objections were received. This will form the basis of the policies that will be proposed.

Government funding for Neighborhood Plans has now been made available for this financial year and an application has been submitted by the Committee.

The continued focus of the committee for the coming months is exploring the Strategy for People and Nature, including liaising with local Farmers and Bio-diversity groups to inform the content of the NP policies.

Figure 31 Below - Parish Magazine Article September 2024

Neighbourhood Plan

Dear Fellow Villagers:

Based on community feedback, the final draft of the vision and objectives of the revised Neighbourhood Plan have been approved by the Steering Group and will be presented to the Parish Council in September. The underlying policies are now being revised or developed.

Grants were again delayed, with April funding becoming available in August, meaning that work has now been able to restart with our consulting advisors. Species reports have been purchased to inform the biodiversity policy and progress has been made on our 'Strategy for People and Nature' draft - a special thanks to those in the community who are most familiar with our environment for helping to develop this vital element which will inform our biodiversity policy(ies).

Residents will have an opportunity to review progress of this and other material at a consultation event before the end of year.

Regards, from the NP Steering Group

Figure 32 Below - Parish Magazine Article October 2024

Neighbourhood Plan (NP) Update

The Committee met on 12th September to review the latest draft of the NP policies, including the Design Code, developed in conjunction with Bluestone Planning and our NEW People and Nature Strategy. It won't be long now until villagers get an opportunity to review progress!

Residents are invited to attend a Consultation event on November 9th in The Greet Hall at 2pm. The purpose of the event is to enable villagers to find out more about the progress of the NP review and to ask questions about the different policies. We're keen to gather as much feedback as possible to ensure the reviewed NP reflects what you, the residents, want in your community, so please try to come along. The more involvement from the community, the stronger the plan — more details on the village email closer to the time.

Neighbourhood Plan (NP) Village Consultation Event

--- Note this NEW DATE*---Wednesday October 30th, 2024

Greet Hall 7.30 - 9pm

Your NP Steering Team now needs to hear our villagers' inputs & experiences to help validate the material developed with support from Bluestone Planning that will underpin our revised plan.

We aim to have a wide cross section of the community participate, so everyone is encouraged to attend. This is an opportunity to help shape how our Parish can continue to support you, and preserve what is important to you, over the years ahead.

Drop-in to our working tables to review and contribute to material including:

- NEW People and Nature Strategy
- NEW Flooding and Sewerage
- NEW Design Code
- · Revised Green Gaps and Local Views
- Revised Heritage and Special Character Areas

Hope to see you there!

RSVP, please email: wandsplan2023@googlegroups.com

*NOT 9 November as published in the Village magazine - apologies!

Figure 34 Below – Email sent to village community

Date: Sun, 6 Oct 2024 at 14:41

Subject: [W&S Community] Our Neighbourhood Plan - Invitation - Village Consultation Event on 30

October @ 7.30pm

To: W&S Community < warborough-and-shillingford-community@gaggle.email>

Dear Villagers,

** Please mark this date in your diaries and join us in the Greet Hall on Wednesday 30 October at 7.30pm for our Neighbourhood Plan (NP) Village Consultation Event ** Note - this is a change from the 9 Nov date published in the Village Magazine

Your NP Steering Team now needs to hear our villagers' inputs & experiences to help validate the material developed with support from Bluestone Planning that will underpin our revised plan.

We aim to have a wide cross section of the community participate, so everyone is encouraged to attend. This is an opportunity to help shape how our Parish can continue to support you, and preserve what is important to you, over the years ahead.

Drop-in to our working tables to review and contribute to material including:

- NEW People and Nature Strategy
- NEW Flooding and Sewerage
- NEW Design Code
- · Revised Green Gaps and Local Views
- Revised Heritage and Special Character Areas

Open to all residents, we'd be very grateful if you could RSVP to wandsplan2023@googlegroups.com to help us manage logistics and materials.

Thanks, and hope to see you there!

W&S NP Steering Committee.

Figure 35 Below – Poster placement in the parish notice board for the village consultation event 30 October 2024



Figure 36 Below – Poster placement in the parish notice board for the village consultation event 30 October 2024



Figure 37 Below – Poster placement in the parish notice board for the village consultation event 30 October 2024



Figure 38 Below – Poster placement in the parish notice board for the village consultation event 30 October 2024



Figure 39 Below – Leaflet dropped to every household in Warborough and Shillingford promoting the village consultation event on 30 October 2024

Neighbourhood Plan (NP) Village Consultation Event

--- Note this NEW DATE*---

Wednesday October 30th, 2024 Greet Hall 7.30pm Start

Your NP Steering Team now needs to hear our villagers' inputs & experiences to help validate the material developed with support from Bluestone Planning that will underpin our revised plan. This is an opportunity to help shape how our Parish can continue to support you, and preserve what is important to you, over the years ahead.

For more information, please see the posters around the village and our Parish Council website - https://www.ws-pc.org.uk/neighbourhood-plan/

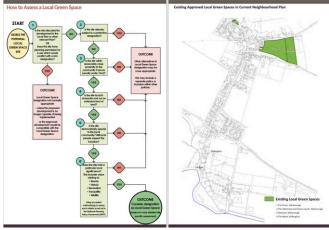
*NOT 9 November as published in the Village magazine

Figure 40 Below – Reminder email sent to the village community promoting the village consultation event 30 October 2024

Date: Wed, 23 Oct 2024 at 13:08 Subject: [W&S Community] REMINDER: Our Neighbourhood Plan - Invitation - Village Consultation Event on 30 October @ 7.30pm To: W&S Community < warborough-and-shillingford-community@gaggle.email> Dear Villagers, Over 400 of you recently responded to the Planning Appeals Inspectorate regarding a speculative application for 90 houses in our parish, so it is great to see that community spirit. Let's make sure that is also reflected in our local legislative policies - Our Neighbourhood Plan is vital to help drive plan-led, rather than developer-led, growth. We need your involvement to advance the updated plan's review, and so if you are able to come along next Wednesday your attendance will be much appreciated. Please RSVP to wandsplan2023@googlegroups.com to help us manage logistics and materials. Thanks, W&S NP Steering Committee. ----Message-Dear Villagers, ** Please mark this date in your diaries and join us in the Greet Hall on Wednesday 30 October at 7.30pm for our Neighbourhood Plan (NP) Village Consultation Event ** Note - this is a change from the 9 Nov date published in the Village Magazine Your NP Steering Team now needs to hear our villagers' inputs & experiences to help validate the material developed with support from Bluestone Planning that will underpin our revised plan. We aim to have a wide cross section of the community participate, so everyone is encouraged to attend. This is an opportunity to help shape how our Parish can continue to support you, and preserve what is important to you, over the years ahead. Drop-in to our working tables to review and contribute to material including:

Figure 41 Below - Village Consultation - Presentation pack





What is an Important View?

- In the context of neighbourhood planning, 'Important Views' refer to views or panoramas that are considered significant to the character and quality of the area.
- These views can be either natural or built-environment based
- They often contribute to the sense of place and amenity within a community.

Can you Provide Examples of Important Views?

Clearly this can be a subjective matter, but there are criteria to set out what is or is not considered to be "important". However, some generally accepted important views often contain:

- Scenic vistas: Panoramic views of the countryside, hills, or rivers. In this instance this could include the Chilterns, the North Wessex Downs and the River Thames and Thame.
- Historic landscapes: Views of significant buildings, monuments, or archaeological sites. These have been identified in our heritage section
- Parish Character and Built Form: Views of the villages with distinctive architecture and design. These have been identified in our Character Appraisal
- Natural features: Yiews of trees, woodlands, rivers, or other natural elements that contribute to the area's character. These have been identified in our Biodiversity section.

What Will Protection of these Views Mean?

Once identified, important views will be protected through neighbourhood plan policies and design codes. This may involve:

- Limiting development that could obstruct or degrade the view.
- Protecting significant trees and hedgerows and other natural features that contribute to the visual quality of the view.
- Maintaining existing public access to viewpoints and their enhancement where appropriate.
- Educational initiatives: Raising awareness of the importance of these views and encouraging their appreciation.

QUESTIONS

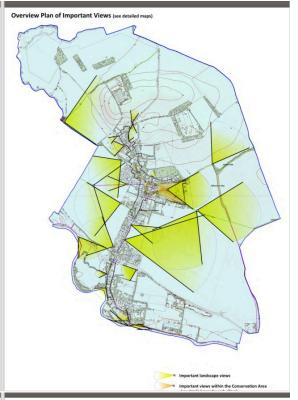
Based on our previous consultation, do you agree with the identified important views?

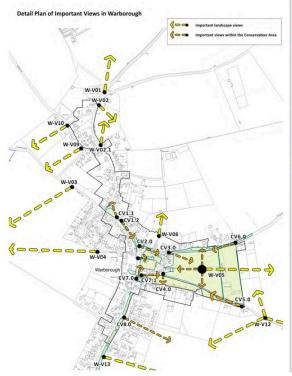
Are there any additional views you feel are important and would like to see?

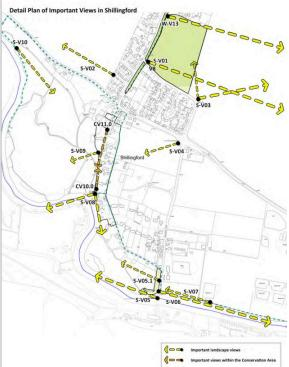




These can be countryside views or urban views, particularly of heritage assets, but must be public from roads and paths and not private views.







Name or ID	Status	Type of View	Reason for Inclusion
WARBO	ROUGH		
W-V01	Existing NDP	This offers significant views of rising farmland where the rolling field and landscape character of the Clay Vale are visible from the A329 as you keeve the village and Conservation Area.	Good Match for Protected View Status (Natural England) - scenic beauty, tranquility, part of the Green Belt.
W-V02	Existing NDP	From the A329 as you enter the village and Conservation Area, now partially obscured by overgrown hedges, but with onward seasonal views to the Wittenham Clumps (North Wessex Downs protected landscape) towards the south.	View as you enter the village and conservation area, partial onward views to the North Wessex Downs (Wittenham Clumps) protected landscape and part of the Green Beit.
W-V02.1	Draft	As you exit the village to the North; provides a rural paddock view and keeps the linearity of the Northern end of the village	As you exit the village to the North; provides a rural paddock view and keeps the linearity of the Northern end of the village. Provides scenic beauty and tranquility.
W-VO3 (FORMER V10)	Existing NDP	Hammer Lane edge of conservation area looking onto North Wessex Downs protected landscape (Wittenham Clumps).	Along the edge of the Warborough Conservation Area there are public uninterrupted views of the North Wessex Downs National Landscape and Wittenham Clumps. The distinct landscape character of the Thames floodplain is displayed. This view has Green Belt protection.
W-VO4 (FORMER V9)	Existing NDP	From Hammer Lane Along the edge of the Warborough Conservation Area there are public uninterrupted views of the North Wessex Downs protected landscape (Wittenham Clumps)	The distinct landscape character of the Thames floodplain is displayed with North Wessex Downs protected landscape (Wittenham Clumps) backdrop. Part of the Green Bet.
W-V05 (FORMER V3)	Existing NDP	View from the Village Green (East), From the Village Green there are expansive views to the Chilterns protected landscape. Highly valued and important to the setting of the Conservation Area.	Highly valued and important to the setting of the Conservation Area. The village green has been allocated as a Local Green Space, the view beyond the village green does not have green protection. High Match for Protected View Status (Natural England). Historically much of this view offered views out to the Chiltens, currently some of this historical view is blocked by the growth.
W-V08 (FORMER AV02)	Draft	View from edge of Conservation Area northwards across open fields enclosed by woodland. It is a PROW but has the feel of a private driveway entrance.	Enclosed woodland view forming an important setting to the Conservation Area and grounds of the Old Vicarage (including Listed Walls and curtilage listed outbuildings
W-V07B (FORMER y05b)	Existing NDP	View from the Village Green (East). From the Village Green there are expansive views to the Chilterns protected landscape. Highly valued and important to the setting of the Conservation Area.	Highly valued and important to the setting of the Conservation Area. The village green has been allocated as a Local Green Space, the view beyond the village green does not have green protection. Historically much of this view offered views out to the Chilterns, currently some of this historical view is blocked by tree growth.
W-V08 (FORMER PV024)	Draft	PROW Footpath by bathing place River Thame to Town Hill	View to Town Hill
W-V09 (FORMER pv21)	Draft	From PROW towards Chilterns, across farmland with avenue of trees alongside	Looking from PROW towards Chilterns protected landscape with avenue of trees Alongside
W-V10 (FORMER V04)	Existing NDP	Along the edge of the Warborough Conservation Area there are public uninterrupted views of the North Wessex Downs protected landscape Wittenham Clumps from the end of Green Lane	The distinct landscape character of the Thames floodplain is displayed.
W-V11 (FORMER V11)	Existing NDP	Views to the open countryside and farmland from the end of the Green north	Provides a valuable open public view and contribute to the setting of the conservation area.

		Multi-directional view taken from village Green South Bridleway which is also a farm track which links to the Warborough Millenium Walk and tracks to Benson and	As walk, cycle or gallop up bridleway towards Warborough this view of trees maintains the open countryside feel, shortly afterwards turn the corner and enter Warborough.
W-V12 (FORMER PV25, PV06 and AV7	Draft	Roke. " View north-west to fields and woodland from green south brideway before entering Warborough. View south-west to North Wessex Downs National Landscape (Wittenham Clumps).	The village Green South Bridleway is the most widely used countryside village path and is very soppiler walk for enablers, feel of the village, which is so highly valued by the residents, and is key to the inwards view of the village. The view beyond Plough Field has Green Belt Protection. High Match for Protected View Status (Natural England). Seek Loca Green Space protection
		View east from PRoW over to open countryside and Chilterns protected landscape to the east	Expansive, wide-ranging, long-distance view and to Chilterns protected landscape
W-V12.1 (FORMER pv20)	Draft	From the PRoW as enter Warborough from Benson, long ranging views towards North Wessex Downs protected landscape.	Looking back towards W&S & the North Wessex Downs protected landscape from the intersection of the public right of way, permission path and footpath to Benson
W-V13 (FORMER AV08)	Draft	First open view as you exit build area of Warborough over the last remaining gap separating Warborough and Shillingford settlements to the open countryside /Chilterns ADBNB to the east	Expansive, long distance view and to Chilterns National Landscape
W-V14 (FORMER AV01	Draft	From Henfield View across the fields to the west towards Green Lane with North Wessex Downs protected landscape	Expansive, long distance view towards North Wessex Downs protected landscape
W-V15 (FORMER PV048)	Draft	PROW from lagoon at Diagonal path, historic stone in foreground,	View of village nestling low in Thames Flood Plain across arable farmland with far reaching views to the Chilterns
CV1.1	_	ration Area Views	Important Conservation Area view Capturing the Greet Hall. Ro
(FORMER AV3)	Draft	Important street scene along A329 Thame Road. View towards Greet Hall as per Conservation Area Appraisal	Important Conservation Area view Capturing the Greet Hall, Ro Ayot and numerous heritage assets
CV1.2 (FORMER AV4)	Draft	View south along Thame Road	Important Conservation Area view / including numerous heritage assets
CV2.0 (FORMER AV05)	Draft	View adjacent to St Laurence Hall east towards The Green	Important Conservation Area view / including numerous heritage assets including the Church and Village Hall from the Thame Road
	Draft	Church and Lynch Gate	Conservation Area view - Street scene view focus on the
CV2.1 (FORMER AV05B)			Church, but with numerous heritage assets
(FORMER	Draft	View from northwest corner of village green towards allotment gardens with Childrens protected landscape in the background	Church, but with numerous hentage assets Conservation Area view - across the village green with Chilterns protected landscape in the background.
(FORMER AV05B) CV3.0 (FORMER	Draft Existing NDP	allotment gardens with Chilterns protected landscape in	Conservation Area view - across the village green with
(FORMER AV058) CV3.0 (FORMER AV08)		allotment gardens with Childrens protected landscape in the background The street scene along the part of the Green North nearest	Conservation Area view - across the village green with Chilterns protected landscape in the background.
(FORMER AV058) CV3.0 (FORMER AV08) CV4.0 (FORMER V12) CV5.0 (FORMER	Existing NDP	allotnent gurdens with Chiltems protected landscape in the background The street scene along the part of the Oreen North nearest the Thame Road, and towards the 6 Bells View from southeast corner of village green towards	Conservation Area view - across the village green with Childrens prefacted landscape in the background. Moles a valuable contribution to the Conservation area. Conservation Area view - across the village green and

Criteria for Identifying Important Views:

The Landscape Institute provides guidance for identifying important views in neighbourhood plans. Key criteria include:


- Visual Quality: The view should possess exceptional visual appeal, offering a sense of awe, wonder, or aesthetic pleasure.
- Distinctiveness: The view should be unique or rare, standing out from surrounding landscapes due to its composition, elements, or cultural significance.
 Cultural or Historical Significance: The view may hold cultural or historical value, being associated with significant events, people, or landmarks.
- Community Importance: The view should be valued by the local community, with evidence of its significance in shaping the area's identity and character.
- Accessibility: The view should be accessible to the public, allowing for its enjoyment and appreciation.
- Vulnerability: The view should be assessed for its susceptibility to change or development pressures.
 Views that are particularly vulnerable to negative impacts may require additional protection.




How to Assess the Impact of Development on Important Views:

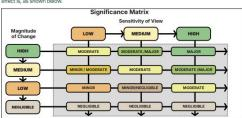
The views were assessed as to how development may impact the vie

This was looked at in terms of how sensitive the view is considered to be and how development may impact upon the view.





A combined assessment of sensitivity and magnitude is undertaken to determine how significant an effect is, as shown below.



Green Gaps

Many terms are used to refer to land between neighbouring settlements that are vulnerable to physical or visual coalescence, including 'green gap' as we have used here.

Please be aware that the western side of the Parish falls within the Green Belt and in this regard, gaps have not been proposed as it is felt that the area is adequately covered by this policy.

What is the Purpose of a Green Gap?

- It allows for the preservation of Open Space within and between settlements: These gaps help to maintain green spaces within villages and built up areas. It should be noted that designation does not necessarily provide public access or recreational opportunities.
- recreational opportunities.

 2. Prevention of Sprawl and Creep of Development:
 By creating a physical barrier between
 settlements, local gaps can help to prevent urban
 sprawl and maintain a sense of place and
 individual identity between areas. Particularly
 where areas are very different historically as in
 the case here.
- 3. Flood Prevention: Green spaces can act as natural floodplains, absorbing excess water and reducing the risk of flooding. Even away from river flooding, there are many areas within the Parlish where surface water and groundwater levels are high. Such open spaces allow for containment of such water and prevent further damage to property.
- Noise and Pollution Reduction: Trees, hedgerows and other vegetation can help to mitigate noise and air pollution from nearby busy roads.
- 5. Biodiversity Conservation: Green gaps can provide important habitats for wildlife, supporting biodiversity and ecological connectivity. Even on arable fields, the presence of boundary trees and hedgerows are important, as is the opportunity to roam and forage among crops.
- Visual Amenity: Local gaps can enhance the visual appeal of an area, providing a sense of openness and reducing visual clutter.
- The proposed gaps are considered essential to ensure that the villages does not merge and or lead to further merger from other settlements

QUESTIONS

Do you agree with the identified Green Gaps and important open frontage designations?

Are there any additional gaps or frontage designations you feel are important and would like to see?



What does Designation Mean?

The Warborough and Shillingford NDP will identify the location of the gap(s) and include policies to set out the types of development which will be permitted, based on the following principles:

- It would not diminish the physical and / or visual separation of settlements; and
- It would not individually or cumulatively with other existing or proposed development compromise the integrity of the gap.

Where are the Gaps Proposed and Why?

There are three proposed gaps:

There are intere proposed gaps:

1. Plough Field - this gap is the last remaining gap between the villages of Warborough and Shillingford. The gap extends over a flat area of land, which currently provides a clear visual separation between the two settlements as one approaches from the east.

- When viewed from the edge of Warborough traveilling toward Shillingford, there are hedgerows along Thame Road and New Road, which can block views in summer months (when the hedges have not been cut), but at other times of the year there are full and uninterrupted views.
- There are also a number of key public vantage points which are also open year-round along the field edges.
- As the last remaining field between the two settlements, it is key that this should not be developed to maintain the separate identities of the settlements, which are distinctly different.
- the sementerits, writer are districtly otherent.

 2. Thame Road the approach to Warborough from the north is extremely low key and rural in nature. Although there is one property on the eastern side of the village, this is very well screened and cannot easily be seen. In this regard, the impression of the eastern side of the village is a well vegetated environment with small enclosed field parcels. This is unlike the other areas of the village which have vast open arable fields giving rise to long distance views.
- This area of land originally formed an area of small orchards, which is very much characteristic of historic Warborough. Whilst none of the trees survive on site the small enclosed field parcels highlight the historic land use which can be identified on plans until the 1980s.
- The site is considered a small, but important green gap to maintain the rural countryside to village transition that is currently experienced.
- village transition that is currently experienced.

 3. Henley Rd / Wallingford Rd. prior to the construction of the Shellingford Roundabout, a crossroads existed with the Old Bell Inn as its landmark feature. The fields to the southwest were visually open and a clear view of the properties or Wharf Road (now the Conservation Area) could be gained. Little has changed from this time and the area still provides an important gap between the Conservation Area and the busy Wallingford and Henley Roads.
- The area around the roundabout has been urbanised with signage and other visual clutter. It is important that no further urbanisation of this area takes place. It is essential that the setting to the Shillingford Conservation Area is not eroded further.

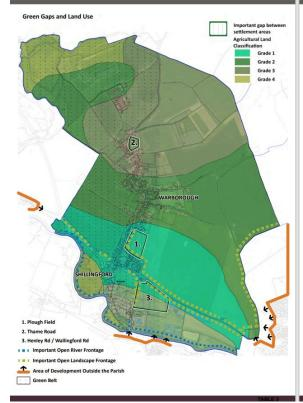
What Other Designations are There?

There are two other important landscape designations shown:

- designations shown:

 Important Open River Frontage this is an area alongside the Thames which has a unique waterside frontage. The views of the expansive River Thames are enhanced by its relatively undeveloped nature. Whilst there are some pockets of development outside of the Parish, this remains largely a clear and unobstructed area. It is enjoyed by walkers along the long distance Thames Path and from the key vartage point on the Listed landmark Shillingford Bridge.
- There is an overwhelming sense of tranquillity in this area, set within a key landscape environment that warrants future protection from adverse impacts.
- impacts.

 Important Open Landscape Frontage some areas of the adjacent parishes have been subject to extensive development within recent years. Many of which if extended further, could adversely impact the rural nature of Warborough and Shillingford without sufficient landscape mitigation.
- The approach along the Henley Road from Benson is particularly important. Here there is a key low native hedgerow frontage alongside the road, gives open and expansive views towards the village of Warborough. Where glimpsed views of built from are nestled among a treelined backdrop to the northwest.
- Warwick Spinney, on the Parish Boundary is an important parish wildlife site, which is often overlooked. Maintaining an undeveloped buffer is particularly important in terms of wildlife corridors.
- To the southwest of the Henley Road, the verdant, well wooded edge of the River Thames is apparent and highly visible in this area of low lying flood plain. A similar view exists on the western edge of Shilllingford along the Henley Road.
- It is considered important to maintain the rural approaches to the village and to ensure that further urbanisation through development or features that has currently taken place does not intrude further into the landscape.



Flooding, Drainage and Sewage Issues

- The Environment Agency (EA) flood risk maps shown that a significant part of the Parish are covered by flood zones or flood warning areas.
- In addition, there are areas which are affected by surface water and ground water flooding problems.
- To date residents have submitted information which highlights local areas of flooding which are not highlighted on the EA map.
- The surface water / sewer problems shown are partly to the low level of the surrounding land and also to the ground conditions in the area (including increased levels of development and hard surfacing).
- The Steering Group have been working hard to compile all of the flooding and drainage evidence submitted to support the Neighbourhood Plan.
- Neignbournood Plan.

 The policies will seek to ensure all of these areas are clearly identified to planning officers and developers and make it clear to see the current areas of concern and the information required to accompany development proposals.

QUESTIONS

You have previously provided information on flooding in the Parish. What do you think about the <u>official</u> flood maps shown - do you agree with the areas highlighted?

Are there any other key problem areas that you would like to see highlighted? If so, where and why?







Detail View Surface Water Flooding - Warborough Low risk of surface water flooding Medium risk of surface water flooding High risk of sur

Biodiversity

Purpose

To develop options to maintain and enhance the quality and diversity of the natural biodiversity of the parish.

Focus

The display information has been prepared to look at the following elements

- Protection and enhancement of biodiversity and features where we want to avoid irreversible losses.
- Ensuring that new developments do not threaten biodiversity and positively encourage it.
- Augment and enrich existing wildlife areas and promote new habitat-rich areas which deliver net gains in biodiversity

What are the Designated Areas?

- A Conservation Target Area (CTA) is a designated area that's important for wildlife conservation.
- It is where targeted conservation efforts will have the greatest benefit.
- The boundaries of CTAs are defined, but they should be interpreted with some flexibility. It is recommended that the boundaries should be reviewed regularly, particularly as conservation action takes effect and new information becomes available. In this regard, our work with the Neighbourhood Plan seeks to update the current position.
- A Local Wildlife Site (LWS) is an area of land that is important for wildlife and is designated as a nonstatutory protected site.
- A LWS includes rare or threatened habitats and species that are important for nature conservation. They are identified using scientific criteria and ecological surveys.
- They are a key part of Oxfordshire's ecological network and play a vital role in conserving wildlife.
- They are corridors for wildlife, connecting different areas of land.
- Priority Habitats are deemed to be of principal importance for the purpose of conserving biodiversity, being listed in the National Biodiversity Strategy and Action Plan.
- . The Parish has traditional orchards, deciduous

QUESTIONS

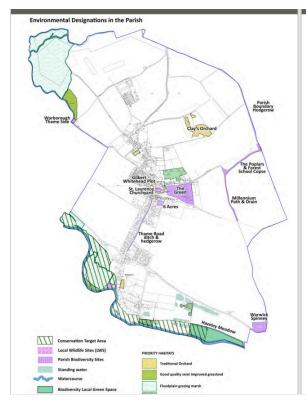
Do you think people are aware that these biodiversity areas exist?

Take a look at the plans and background work and see if there are there any other potential biodiversity areas that you would like to see highlighted?

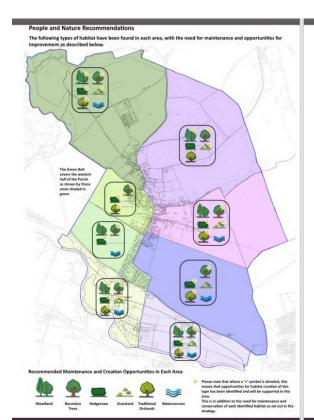


woodland, semi improved grassland and floodplain grazing marshes.

There are also individual Parish Biodiversity Sites, which have been identified on the plans shown. These are based on local research and this is set out in the evidence base document entitled A Strategy for People and Nature in Warborough and Shillingford.







Local Heritage

The map above shows the nationally designated listed heritage assets, within the parish these include 13 Grade II, 2 Grade II* buildings / structures and 4 scheduled monuments.

What Are Listed Buildings?

- Grade I: Buildings of exceptional interest, often unique or nationally important.
- Grade II:* Buildings of particular national importance, demonstrating special architectural or historical interest.
- Grade II: Buildings of special interest, warranting preservation.

Historic England provides a comprehensive database of listed buildings in England, including their grade, location, and historical significance. You can search for listed buildings in your area using their online database:

https://historicengland.org.uk/

What Are Non-Designated Heritage Assets?

In addition to these, the community can propose locally significant heritage assets, known as non-designated heritage assets. These can be buildings, monuments, sites, place or landscapes with significance to be noted in planning decisions.

The criteria for designation is shown on the adjacent table.

How is Asset Identification Helpful?

The identification of these can be used to develop policies within the neighbourhood plan to protect and enhance non-designated heritage assets.

It can enable design guidelines that allow for sensitive development or extension.

The status will be taken into account as a material consideration within planning applications that may affect the area or the surrounding environment.

QUESTIONS

Based on our previous consultation and work undertaken by SODC, do you agree with the identified nondesignated heritage assets?

Are there any additional assets you feel are important and would like to see?

Do you agree with boundary of the Special Character Area?

Special Character Area

Within Shillingford it is considered that the area to the north of the Conservation Area possesses unique and distinctive characteristics that warrant further protection.

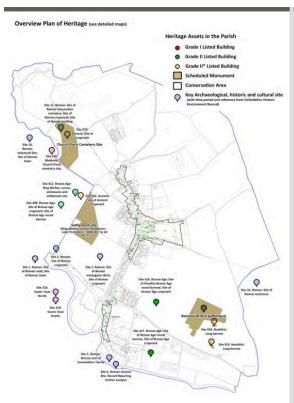
Why is it considered important?

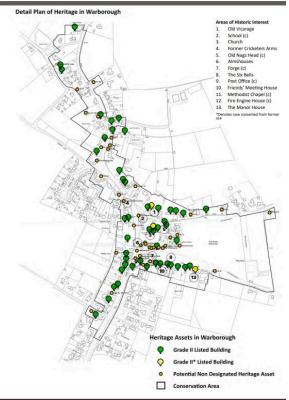
- Historical significance: The area has a rich historical heritage including the site of former public houses, brewery and industrial works.
- It is also sited at an important crossroads of the east-west London Way and from the landing stage and Wharf at the River Thames to the
- Architectural interest: The area has a number of distinctive buildings and interesting architectural styles.

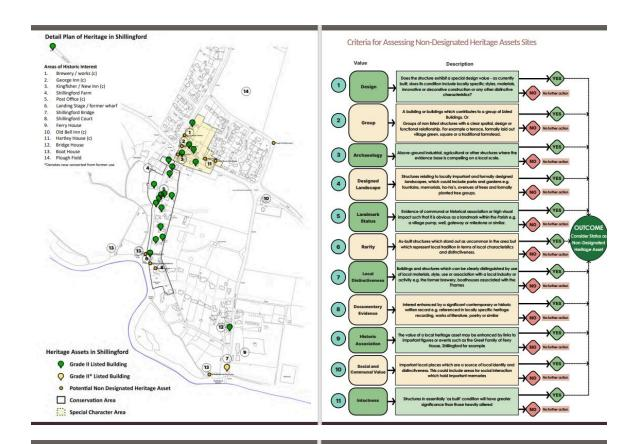
How can the Character Area be Used?

SCAs are important for several reasons:

- Preservation of heritage: They help to protect the area's unique character and heritage.
- Community identity: They contribute to the sense of place and community identity.
- Design guidelines: Setting out standards for new development to ensure it is compatible with the area's character and enable future enhancements.







List of Potential Non-Designated Heritage Assets

Warborough

Shillingford		
Name	Status	Value
The Kingfisher	Draft	Social, Group, Landmark
The George Inn	Draft	Design, Social, Group, Landmark
Part of former brewery	Draft	Design, Group, Landmark
Hartley House	Draft	Design, Group, Landmark
Hartley House Outbuildings	Draft	Design, Group, Landmark
The Wharf	Draft	Social, Group, Landmark
Shillingford Court	Draft	Design, Group, Landmark
Shillingford Bridge Boat House	Draft	Design, Group, Landmark
Shillingford Court Boathouse	Draft	Design, Group, Landmark
Telephone Box	Draft	Landmark, Social
Plough Field Monument	Draft	Landmark, Historic, Social



Name	Status	Value
War Memorial	CAABN	Landmark, Historic, Social
Sports Pavilion	CAABN	Landmark, Historic, Social, Group
Greet Memorial Hall	CAABN	Landmark, Historic, Social
St Laurence Hall	CAABN	Landmark, Historic, Social
No 44 Violets Farm	CAABN	Design, Group, Local
No 108	CAABN	Design, Local
No 28	CAABN	Design, Local
No 201 The White House	CAABN	Design, Local
No 193	CAABN	Design, Local
No 78	CAA LL	Local, Historic
No 183	CAA LL	Design, Local, Group
No 74	CAABN	Design, Local, Group
No 72	CAABN	Design, Local, Group
No 177	CAABN	Design, Local, Group
Gateway	CAABN	Landmark, Social
Nos 48 - 50	CAABN	Design, Local, Group
No 151	CAA LL	Design, Local, Group
Former Cricketers Arms	CAABN	Design, Local, Social, Group, Landmark
Post Office	CAABN	Social, Local, Group
Former Chapel	CAABN	Landmark, Local, Historic, Social, Group
Nos 40 - 42	CAABN	Design, Local, Group
Nos 23-25	CAABN	Design, Local, Group
No 14	CAABN	Design, Local, Group
No 131 Middle Farm	CAABN	Design, Local, Group
No 4 Blacksmiths Cottage	CAABN	Design, Local, Group
Old Forge	CAABN	Landmark, Local, Historic, Group
No 38 Jubilee Cottage	CAABN	Design, Local, Group
Nos 103, 105, 107A	CAABN	Design, Local, Group
No 1 Grn Lane	CAABN	Design, Local, Group
No 34	CAABN	Design, Local, Group
No 39	CAABN	Design, Local, Group, Landmark
Nos 24 26	CAABN	Group
No 25	CAA LL	Local, Group
No 7 The Green	CAA LL	Design, Local, Group
No 9 The Oaks	CAA LL	Design, Local, Group
No 11 Lawrence Cott	CAA LL	Design, Local, Group
No 17 Cranbrook Cott	CAA LL	Design, Local, Group
No 19 Sunnyside	CAA LL	Design, Local, Group
The Gables	CAABN	Design, Local, Group
No 3 The Green	CAABN	Design, Local, Group

Character Appraisal and Design Code

What is a Design Code?

A design code sets out a number of rules for new developments in a simple concise and illustrated way which is specific to your parish

They are often divided into different elements such as codes for household and small scale development, for businesses or for large scale development for example.

These are based on the an analysis of the character of an area and identifying what makes it special or appealing. These elements along with a series of other factors are used to create a Code which is specific to your local

The Design Code and the Character Appraisal of the Parish are based on the National Design Guide which was published in 2019 and National Model Design Code in 2020. Whilst a lot guidance in the documents relates to a more urban environment than Warborough and ugh and more urban environment than warborough and Shillingford, there is also lot of guidance that can be used at Parish level. In general, they set out the characteristics of well designed places and demonstrates what good design means in principle and in practice.

Who Will Use it?

It is intended to be used by local authorities in determining applications and by the Parish Council and the local community in responding to proposals.

t is equally important for applicants and developers when drawing up their proposals allowing them to understand and establish design expectations.

Why do we Need it?

It is really important that we retain the elements of the Parish which make it unique and so valued by our community.

The Character Appraisal and Design Code has identified that design and appearance of buildings in the Parish including their materials is extremely important. As is how they are laid out around our green spaces, our mature trees and hedgerows

The value of the history of our Parish is also a key element and should be celebrated where possible and recorded for future generations.

How Have we Responded to Climate Change?

With SODC having declared a Climate Emergency, a section of the Design Code looks at sustainability and climate change for new development.

We have identified that this is to be undertaken through a number of different methods including:


- Appropriate design
- Using the individual site characteristics (such as maximising sun and shade)
 Use of thermally efficient materials and design of buildings
- Rainwater harvesting and grey-water recycling
- · Renewable energy technologies

The appropriateness of each will depend on location and other factors such as landscape and heritage designations for example.

More details are highlighted overleaf.

We have set out some extracts from our draft Design Code in this exhibition, with the full document available online. We would like your opinion on the work undertaken so far.





Common Name	Lette Name	Size and Type	Soil Sultability
TREES			
Park House		: 1000	: =
Alex	Annapations.	: 144	
		: ===	= =
Down or Make 19th	Date prisoner	: 242.	
	Outpiess hands	: 125	: Chall
-	Corplan available	: ===	· Out
Person Ordered	Crotosper landgate	:=	: 545
-	Crateges Desegree	:==	Stage
-		: ==	: 5
*******	Name and Address of the Owner, where	: ==	: =
	Propins assessed	: ===	- CAN
	luc opalishum	: =_	: =
		: ===	: =
Cred Apple	Make agreement	: ==	- Lay - Cult - Lay - Cult - Cult - Cult
-	Moree nigre	:=_	===
State Plan	Place options to	: 5	: Code : Look : Spek
-	-	: 13	- int
Aspen	Papalartenia	: ==	: =
Speed Charry	-	: 222_	: =
Bid Charry	-	: prepara	- 24
Males Outs	-	: 12	: =
-	-	: 155	- Sand - Sand
Ocal William	tok mpros	:==	: 000
	-	: ===	= =
****		: Man	
Norman	-	=	: 24
With the last			- Stade - Grand - Gra
C372037253	9 (1.08/8/27.120)	: 555	- Lean
Deglob Your	Transients.	: 100	: 22
	TB:	: ==	: 04
Line, imprisoned	Tite piotyphyline	: 55	: 57
Um,	Therespon	: ==	: =
HEDGEROW PLAN - Hunthers - Real Mayle Green - Head			





Figure 43 Below – Picture from the village consultation event 30 October 2024



Figure 44 Below – Picture from the village consultation event 30 October 2024



Figure 45 Below – Thank you email sent to the village community

Date: Thu, 31 Oct 2024, 10:51
Subject: [W&S Community] NP Consultation Event and Feedback
To: <warborough-and-shillingford-community@gaggle.email>

Good morning

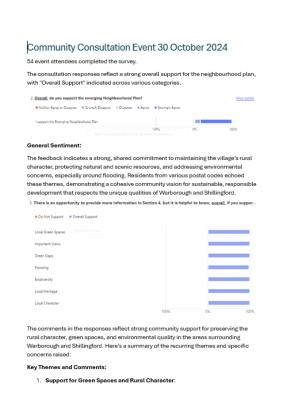
Thank you to everyone that attended the Neighbourhood Plan Consultation Event held in The Greet Hall last night; it was an excellent turn out and we are very grateful for all your support. As mentioned last night, some of the material is now available on the Warborough Parish Council website, https://www.ws-pc.org.uk/neighbourhood-plan/

Residents are also asked to complete the questionnaire by following the link on the PC website page above. The **deadline** for feedback is the Close of Business on **WEDNESDAY 6TH NOVEMBER 2024.**

If you have any questions, please email wandsplan 2023@gogglegroups.com

Thank you The Neighbourhood Plan Steering Group

Figure 46 Below - Summary of village consultation feedback received



- Many respondents expressed a desire to protect green spaces, specifically highlighting areas like Rough Field. This area is seen as a crucial buffer between villages, preventing encroschment and maintaining the visual and environmental separation from other local developments, particularly Benson.
- Views of the Chilterns and scenic landscapes around Warborough and Shillingford were noted as defining elements of the village's character.
 Respondents advocated for preserving these vistas to maintain the rural atmosphere.
- o Additional areas were suggested for consideration

2. Flooding and Water Management:

- Flooding is a primary concern, with comments on recent flooding events and ongoing issues with surface water, rising water tables, and inadequate drainage. Areas like Thame Road, New Road, and sections around the Thames River are frequently mentioned for their vulnerability to flooding.
- Respondents suggested that future development should be carefully managed to avoid exacerbating these issues. Some comments also requested enhanced drainage systems or infrastructure improvements to mitigate future flooding risks.

3. Conservation and Biodiversity:

- Respondents showed a strong interest in preserving local biodiversity.
 There were mentions of specific species observed in the area, such as barn owls, otters, and deer, which contribute to the environmental richness valued by the community.
- Calls for planting trees and maintaining hedges as part of conservation efforts were raised, as these contribute to species diversity and environmental health in the village.

4. Heritage and Community Assets:

- Several respondents emphasized the importance of protecting historic sites and community assets, such as the 6 Bells Pub, which holds cultural and historical significance.
- Views of landmarks like Wittenham Clumps and traditional village greens were highlighted as cherished community assets. Some respondents requested formal recognition or designation for certain areas to ensure their protection.

5. Opposition to Encroaching Development:

- There is a strong sentiment against overdevelopment, particularly from nearby areas like Benson. Respondents fear that additional housing developments will erode the rural identity, increase traffic, and strain local resources.
- Specific concerns about "monopoly houses" and the negative impact of high-density developments underscore the desire for thoughtful planning that respects the village scale and setting.

6. Community Engagement and Documentation:

Some respondents encouraged broader community engagement to
ensure the plan reflects the needs and values of all residents. They also
suggested improving documentation of current conditions, particularly
for flooding patterns, to provide a more accurate foundation for planning
feetiene.

Summary:

Overall, the responses demonstrate a strong alignment on preserving green spaces, addressing water management challenges, and protecting community assets from overdevelopment. Concerns are largely unified, underscoring a shared commitment to maintaining the character and environmental integrity of Warborough and Shillingford.

- Comments on Local Green Spaces: Suggestions included identifying buffer zones and specifying key areas around heritage properties. Respondents from postal codes like "OXIO 7DN" and "OXIO 7EX" emphasised additional green spaces and buffer areas, aligning with broader themes of preservation and enhancement.
- 3. Views and Gaps: Many responses highlighted the importance of protecting views and maintaining green gaps. Comments from "OX10 7DN" and surrounding areas identified specific views, such as those from Six Acra development, that respondents felt should be protected to preserve the rural sesthetic.
- 4. Flooding Concerns: Flooding issues were noted, with responses focusing on areas like Green South and village drainage ditches. There is a clear desire for improved flood prevention measures, especially in areas where ditches are filling up, posing risks to local infrastructure.
- 5. Biodiversity and Heritage: Support for biodiversity efforts was strong, and additional suggestions from residents included areas for protection that could enhance local wildlife and biodiversity corridors. Heritage and local character comments emphasies dhe importance of shielding new developments to preserve village charm, especially in the context of historical assets.

This summary indicates strong community alignment on protecting green spaces, managing development in a way that respects local character, and addressing environmental issues.

Online Consultation event 30 October – 6 November 2024

78 responses were received over the consultation period, covering a variety of local postcodes.



The consultation responses reflect a strong overall support for the neighbourhood plan.



A summary of key themes includes:

1. General Support: Across responses, there was consistent support for aspects like the Emerging Neighbourhood Plan, Local Green Spaces, Important Views, Green Gaps, and Biodiversity. Most respondents expressed "Overall Support" for these initiatives, inclicating strong alignment with the proposed planning efforts.
3. There is an opportunity to provide more information in Section 4, but it is helpful to base, googli 67 you support.



Figure 47 Below - Parish Magazine Article December 2024

Warborough & Shillingford Neighbourhood Plan (WSNP) Update:

A Neighbourhood Plan Consultation Event took place the evening of 30th October 2024 at the Greet Hall; thank you to all those villagers that attended. It was a very successful event and the NP Committee were delighted to share and discuss the expanded evidence around Flooding, Climate Change, Design Code, Landscape and Bio-diversity and, the emerging policies. Attendees were invited to submit their feedback. Content from the event along with further supporting documentation were published on the Parish Council website and was available for 7 working days for review and comments, which will inform subsequent drafts of the revised Neighbourhood Plan.

The Parish Council discussed the progress of the Revised Neighbourhood Plan at their meeting on 6th November 2024 in a Stage Gate Review and agreed that it should pass to Regulation 14 Public consultation, a legal requirement which will last at least 6 weeks. A copy of the draft plan and the supporting information has been made available in the St Lawrence Church for those who are unable to access it online.

Further consultation events will be offered as the revised plan progresses. Please keep an eye on notice boards, the village email, and https://www.ws-pc.org.uk/neighbourhood-plan/

If you have any queries, the team can always be contacted at WandSplan2023@Googlegroups.com

Figure 48 Below – Parish Magazine Article March 2025

Dear Villagers.

Neighbourhood Plan Review - Update

Thank you to those of you who took the time to read and comment on our first draft during the consultation in November and December.

The team are now working with our advisors and SODC to finalise the next draft of the NP. We are carefully considering every point made in the above consultation. Villagers will have another opportunity to comment when we proceed to the next formal Consultation, which we hope to begin shortly. It will last for 6 weeks, and materials will be made available on-line and in person, thanks to the support of St Laurence Church.

As usual, progress will be discussed at the Parish Council meeting and formal notifications will be provided on village e-mail, village noticeboards and the PC's NP webpage https://www.ws-pc.org.uk/neighbourhood-plan/

Your interest and support at every step of the way matters and is very much appreciated.

Kind regards The NP Steering group

Figure 49 Below – Parish Magazine Article April 2025

Dear Villagers,

Neighbourhood Plan Review - April Update

The team have worked with our advisors and SODC to finalise the next draft of the NP. As we write in mid-March, the next step is for the Parish Council to hold an EGM to decide whether to submit it to SODC. SODC will take it forward to another 6-week public consultation, possibly to start in early April. Materials will be made available on-line and in person, thanks to the support of St Laurence Church.

SODC will provide legal notifications, which the team will share on the village e-mail, village noticeboards and via the PC's NP webpage https://www.ws-pc.org.uk/neighbourhood-plan/

After this consultation, the plan and any comments will be subject to independent examination, where a decision will be made as to whether a referendum is required before the plan can be 'made'. Your interest and support at every step of the way matters and is very much appreciated.

The national planning landscape is currently subject to significant change, which we also have to consider where possible.

Kind regards The NP Steering group

5.3 PEOPLE BUSINESSES AND ORGANISATIONS CONSULTED

5.3.1 Consultees Reg 14

The spreadsheet inserted below contains the final list of consultees from the regulation 14 consultation. This was built merging the WS NP 2018 consultee database with the supplied South Oxfordshire District Council (SODC) 2024 Statutory Bodies list as the starting point, with all new 2024 consultees not included in the SODC list then added. Three local businesses were not consulted due to a lack of e-mail addresses on their web page. Some e-mails bounced - many due to old e-mail addresses from 2018 that were no longer valid. One local landowner affected by the Local Green Space policy came forward due to local notifications and was added. The 'action' column describes how we dealt with contacts at regulation 16, with justification where appropriate.

Organisation	Notes	Meth od of Conta ct	Address	Outcome	Action
Oxfordshire County Council	New for 2024	E-mail			
Oxfordshire County Council	New for 2024	E-mail			
South Oxfordshire District Council Vale of White Horse District Council	2018 used separate emails	E-mail			
SODC Planning Department	Added 2018 contact	E-mail			
Dorchester Parish Council	Added 2018 contact - checked/update e-mail	E-mail			
Benson Parish Council	Added 2018 contact - checked/update e-mail	E-mail			
Stadhampton Parish Council	Added 2018 contact - checked/update e-mail	E-mail			
Berrick & Roke Parish Council	Added 2018 contact - checked/update e-mail	E-mail			
Berinsfield Parish Council	Added 2018 contact - checked/update e-mail	E-mail			
Drayton St Leonard Parish Council	Added 2018 contact - checked/update e-mail	E-mail		_	

Brightwell cum Sotwell Parish Council	Added 2018 contact - checked/update e-mail	E-mail E-mail
Newington Parish Council	Added 2018 contact - checked/update e-mail	E-mail E-mail
Chalgrove Parish Council	Added 2018 contact - checked/update e-mail	E-mail
Homes England	New for 2024	E-mail E-mail
Natural England	Same as 2018 Consultee	E-mail E-mail
Environment Agency	2018 email address was planning-wallingford@environmentagency.gov.uk	E-mail
Historic England	Same as 2018 Consultee	E-mail
Network Rail	2018 email address was assetprotectionwester@net workrail.co.uk	E-mail E-mail
National Highways	Same as 2018 Consultee	E-mail E-mail
Marine Management Organisation	New for 2024	E-mail E-mail
		E-mail
ВТ	New for 2024	E-mail E-mail
EE	New for 2024	E-mail E-mail
Three	New for 2024	E-mail E-mail

EMF Enquiries - Vodaphone & O2	2018 were called Cornerstone Telecommunications Infrastructure	E-mail		
Gigaclear	Added 2018 Consultee	E-mail		
		E-mail		
Oxfordshire Clinical Commissioning Group	2018 this email was used oxon.gpc@nhs.net	E-mail		
Buckinghamshire, Oxfordshire and Berkshire West Integrated Care Board	New for 2024	E-mail		
Bath and North-east Somerset, Swindon and Wiltshire Integrated Care Board	New for 2024	E-mail		
Bath and North-east Somerset, Swindon and Wiltshire Integrated Care Board	New for 2024	E-mail		
NHS England	New for 2024	E-mail		
Avison Young (on behalf of National Grid)	2018 this email was used enquiries@nationalgrid.com	E-mail		

National Grid	New for 2024	E-mail		
Cadent (if relevant)	2018 was called National Grid and used this email plantprotection@uk.ngrid.co m	E-mail		
Avison Young (on behalf of National Gas Transmission)	New for 2024	E-mail		
Southern Electric	Added 2018 Consultee	E-mail	Email bounced old contact, no longer relevant investigated & identifed Scottish & Southern Electricity as correct recipient - added and sent	
Scottish & Southern Electric	New for 2024	Email		
British Gas	Added 2018 Consultee	E-mail		
UK Power Networks	New for 2024	E-mail		
	Same as 2018 Consultee	E-mail		

Thames Water - Developer Services					
Thames Water - Planning Policy	New for 2024	E-mail			
Warborough Village Google Group	Added 2018 Consultee (different email address)	E-mail			
Warborough & Shillingford Parish Magazine	Added 2018 Consultee	E-mail		E-mail - bounce back	Remove from Reg 16 consultation
Sport England	Added 2018 Consultee - updated e-mail from info on website	E-mail	-		
CPRE	Added 2018 Consultee - updated e-mail from info on website	E-mail			
OCVA	Added 2018 Consultee - updated e-mail from info on website	E-mail			
Age UK	Added 2018 Consultee - updated e-mail from info on website	E-mail			
Oxfordshire Youth	Added 2018 Consultee - updated e-mail from info on website	E-mail			
Oxfordshire Diocese	Added 2018 Consultee - changed to Canon Mark Humphries	E-mail			

St Laurence Church	Added 2018 Consultee	E-mail		Email bounced - old contact, no longer relevant - was forwarded onto via ex-PCC secretary in capacity as churchwarden	Replace with church warden contact () for Reg 16 consultation
Aisha Stores / Warborough Post Office	Added 2018 Consultee	E-mail			
Six Bells	New email address for 2014	E-mail			
Kingfisher Inn	Added 2018 Consultee	E-mail			
Golden Age of Tennis	New business (from Googlemaps)	Did not send - no direct e-mail addre ss on webp age	Contact page on https://goldenageof tennis.com/pages/c ontact		
Henley Lady Decorators	New business (from Googlemaps)	E-mail			
Refined Running UK	New business (from Googlemaps)	E-mail			

Joanna Carter Wedding Flowers	New business (from Googlemaps)	E-mail			
Hair by Reiah	New business (from Googlemaps)	Did not send - no direct e-mail addre ss on webp age	Contact page on https://booksolo.co/ hairbyreiah/		
Vintner's Lodge Ceramics	New business (from Googlemaps)	Did not send - no direct e-mail addre ss on webp age	Contact page on website:https://www.vintnerslodgeceramics.com/about-the-potter		
Polaris Taxi Service	New business (from Googlemaps)	E-mail			
Jomo Design & Advertising	Added 2018 Consultee	E-mail		E-mail - bounce back	Remove from Reg 16 consultation
High Q Systems	Added 2018 Consultee - haven't been able to validate e-mail	E-mail		E-mail - bounce back	Remove from Reg 16 consultation
Alouette B&B	Added 2018 Consultee	E-mail		E-mail - bounce back	Remove from Reg 16 consultation
Warborough B&B	Added 2018 Consultee	E-mail			

Sue Thirkettle (Landowner)	Added 2018 Consultee	E-mail			
Sue Thirkettle (Landowner)/Rectory Homes	New representative for landowner for 2024	E-mail			
Sue Thirkettle (Landowner)/Rectory Homes	New representative for landowner for 2024	E-mail			
Carter Jonas (Agent for SM Cook)	Added 2018 Consultee	E-mail		E-mail - bounce back	Remove from Reg 16 consultation
Carter Jonas (Agent for SM Cook)	Added 2018 Consultee	E-mail			
SM Cook Shillingford Farm (Landowner)	Added 2018 Consultee	By hand		Hand delivered by Richard Pullen	
Welbeck Land (acting for SM Cook)	New representative for landowner for 2024	E-mail			
Ferry House- Andrew Metcalfe	New representative for landowner for 2024	E-mail			
Kingfisher	Affected by NHDA	E-mail			
(Old George Inn)	Affected by NHDA	By hand	Crossways, 32 Henley Road	Hand delivered by Richard Pullen	
Part of former brewery	Affected by NHDA	By hand	Vintners Lodge, 2 Warborough Road	Hand delivered by Richard Pullen	
Hartley house	Affected by NHDA	By hand	24 Henley Road	Hand delivered by Richard Pullen	
Hartley house	Affected by NHDA	By hand	3 Hartley Close	Hand delivered by Richard Pullen	

Hartley house outbuilding	Affected by NHDA	By hand	The Stables, 2 Hartley Close	Hand delivered by Richard Pullen	
Wharf boathouse	Affected by NHDA	By hand	35 Wharf Road	Hand delivered by Richard Pullen	
Shillingford Court	Affected by NHDA	By hand	1 Shillingford Court, Court drive	Hand delivered by Richard Pullen	
Shillingford Court	Affected by NHDA	By hand	2 Shillingford Court, Court drive	Hand delivered by Richard Pullen	
Shillingford Court	Affected by NHDA	By hand	3 Shillingford Court, Court drive	Hand delivered by Richard Pullen	
Shilllingford court boathouse	Affected by NHDA	By hand	Boathouse, Shillingford Court	Hand delivered by Richard Pullen	
Shillingford Bridge boat house	Affected by NHDA	By hand	BoatHouse, Wallingford Road	Hand delivered by Richard Pullen	
Thame Road verges (N)	Affected by LGS	Email to OCC			
Churchyard	Affected by LGS	Email to PCC secret ary		Reply to say contact details have now changed to Message had been forwarded onto them	Replace with Reg 16 consultation

Thame Road verges (S)	Affected by LGS	Email to OCC			
Poplars & Forest School Copse	Affected by LGS	Email to Upper Farm			
Poplars & Forest School Copse	Affected by LGS	Email to Upper Farm			
Poplars & Forest School Copse	Affected by LGS	Email to Upper Farm			
Land adjacent to bridge (west of road)	Affected by LGS	By hand	BoatHouse, Wallingford Road	Hand delivered by Richard Pullen	
Thame Road verges	Affected by LGS	Email to OCC			
Plough Field	Affected by LGS	By hand	Shillingford Farm, Wharf Road	Hand delivered by Richard Pullen	
Hazeley Meadows - (1) Jonathan Harry Wharton Hamilton (2) Simon Anthony John Pallett and (3) Stephen Michael Cook as Trustees of the "S M Cook Life	Affected by LGS	By hand	Shillingford Farm,	Hand delivered by Richard Pullen	
Interest Share of the			Wharf Road		

BM Cook Settlement"					
Warwick Spinney - Benson Community Association	Affected by LGS	E-mail			
Plough Field	Affected by Green Gap	By hand	Shillingford Farm, Wharf Road	Hand delivered by Richard Pullen	
Carter Jonas (Agent for SM Cook)	Affected by Green Gap	E-mail		E-mail - bounce back	Remove from Reg 16 consultation
Carter Jonas (Agent for SM Cook)	Affected by Green Gap	E-mail			
Welbeck Land (acting for SM Cook)	Affected by Green Gap	E-mail			
Cuckoo Pen	Affected by Green Gap	E-mail			
Sue Thirkettle (Landowner)/Rectory Homes	Affected by Green Gap	E-mail			
Sue Thirkettle (Landowner)/Rectory Homes	Affected by Green Gap	E-mail			
SE of Shillingford rbt	Affected by Green Gap	By post - addre ss identified by consu	Anthony Clifford Anchors of 16 Drake Avenue. Didcot OX11 0AD.	Posted (first class) by Richard Pullen on 14/11	

		Iting land registr y		
Becky Lewis-Miller (self identifed)	Affected by LGS	Stand alone e-mail on 15/11	Contact with team made in response to community notification to self-identify as landowner	Add to Reg 16 consultation
St Laurence School	Added 2018 Consultee - updated e-mail to school office	E-mail		
Warborough & Shillingford Preschool	Added 2018 Consultee	E-mail		

5.3.2 Consultees Reg 16 based on Reg 14 outcome

The spreadsheet inserted below takes the actions applied to the 2024 Consultees Reg 14 spreadsheet inserted above as the reference point and adds in any individual responders to the reg 14 consultation who were previously not included to form a new regulation 16 list of consultees.

Organisation	Notes	Method of	Address
		Contact	
Oxfordshire County Council	New for 2024	E-mail	
Oxfordshire County Council	New for 2024	E-mail	
South Oxfordshire District Council	2018 used separate	E-mail	
Vale of White Horse District Council	emails		
SODC Planning Department	Added 2018 contact	E-mail	

Dorchester Parish Council	Added 2018 contact - checked/update e-mail	E-mail	
Benson Parish Council	Added 2018 contact - checked/update e-mail	E-mail	
Stadhampton Parish Council	Added 2018 contact - checked/update e-mail	E-mail	
Berrick & Roke Parish Council	Added 2018 contact - checked/update e-mail	E-mail	
Berinsfield Parish Council	Added 2018 contact - checked/update e-mail	E-mail	
Drayton St Leonard Parish Council	Added 2018 contact - checked/update e-mail	E-mail	
Brightwell cum Sotwell Parish Council	Added 2018 contact - checked/update e-mail	E-mail	
Newington Parish Council	Added 2018 contact - checked/update e-mail	E-mail	
Chalgrove Parish Council	Added 2018 contact - checked/update e-mail	E-mail	
Homes England	New for 2024	E-mail	
Natural England	Same as 2018 Consultee	E-mail	
Environment Agency	2018 email address was planning- wallingford@environment- agency.gov.uk	E-mail	
Historic England	Same as 2018 Consultee	E-mail	
Network Rail	2018 email address was assetprotectionwester@ne tworkrail.co.uk	E-mail	
National Highways	Same as 2018 Consultee	E-mail	
Marine Management Organisation	New for 2024	E-mail	
BT	New for 2024	E-mail	

EE	New for 2024	E-mail	
Three	New for 2024	E-mail	
EMF Enquiries - Vodaphone & O2	2018 were called Cornerstone Telecommunications Infrastructure	E-mail	
Gigaclear	Added 2018 Consultee	E-mail	
Oxfordshire Clinical Commissioning Group	2018 this email was used oxon.gpc@nhs.net	E-mail	
Buckinghamshire, Oxfordshire and Berkshire West Integrated Care Board	New for 2024	E-mail	
Bath and North-east Somerset, Swindon and Wiltshire Integrated Care Board	New for 2024	E-mail	
Bath and North-east Somerset, Swindon and Wiltshire Integrated Care Board	New for 2024	E-mail	
NHS England	New for 2024	E-mail	
Avison Young (on behalf of National Grid)	2018 this email was used enquiries@nationalgrid.co m	E-mail	
National Grid	New for 2024	E-mail	
Cadent (if relevant)	2018 was called National Grid and used this email plantprotection@uk.ngrid.com	E-mail	
Avison Young (on behalf of National Gas Transmission)	New for 2024	E-mail	
Scottish & Southern Electric	New for 2024	Email	
British Gas	Added 2018 Consultee	E-mail	

UK Power Networks	New for 2024	E-mail	
	Same as 2018 Consultee	E-mail	
Thames Water - Developer Services			
Thames Water - Planning Policy	New for 2024	E-mail	
Warborough Village Google Group	Added 2018 Consultee (different email address)	E-mail	
Sport England	Added 2018 Consultee - updated e-mail from info on website	E-mail	
CPRE	Added 2018 Consultee - updated e-mail from info on website	E-mail	
OCVA	Added 2018 Consultee - updated e-mail from info on website	E-mail	
Age UK	Added 2018 Consultee - updated e-mail from info on website	E-mail	
Oxfordshire Youth	Added 2018 Consultee - updated e-mail from info on website	E-mail	
Oxfordshire Diocese	Added 2018 Consultee - changed to Canon Mark Humphries	E-mail	
St Laurence Church	Added 2018 Consultee	E-mail - now sending to	

		church warden	
Aisha Stores / Warborough Post Office	Added 2018 Consultee	E-mail	
Six Bells	New email address for 2014	E-mail	
Kingfisher Inn	Added 2018 Consultee	E-mail	
Henley Lady Decorators	New business (from Googlemaps)	E-mail	
Refined Running UK	New business (from Googlemaps)	E-mail	
Joanna Carter Wedding Flowers	New business (from Googlemaps)	E-mail	
Polaris Taxi Service	New business (from Googlemaps)	E-mail	
Warborough B&B	Added 2018 Consultee	E-mail	
Sue Thirkettle (Landowner)	Added 2018 Consultee	E-mail	
Sue Thirkettle (Landowner)/Rectory Homes	New representative for landowner for 2024	E-mail	
Sue Thirkettle (Landowner)/Rectory Homes	New representative for landowner for 2024	E-mail	
Carter Jonas (Agent for SM Cook)	Added 2018 Consultee	E-mail	
SM Cook Shillingford Farm (Landowner)	Added 2018 Consultee	By hand	Shillingford Farm, Wharf Road
Welbeck Land (acting for SM Cook)	New representative for landowner for 2024	E-mail	
Ferry House- Andrew Metcalfe	New representative for landowner for 2024	E-mail	
Kingfisher	Affected by NHDA	E-mail	
(Old George Inn)	Affected by NHDA	By hand	Crossways, 32 Henley Road
Part of former brewery	Affected by NHDA	By hand	Vintners Lodge, 2 Warborough Road
Hartley house	Affected by NHDA	By hand	24 Henley Road

Hartley house	Affected by NHDA	By hand	3 Hartley Close
Hartley house outbuilding	Affected by NHDA	By hand	The Stables, 2 Hartley Close
Wharf boathouse	Affected by NHDA	By hand	35 Wharf Road
Shillingford Court	Affected by NHDA	By hand	1 Shillingford Court, Court drive
Shillingford Court	Affected by NHDA	By hand	2 Shillingford Court, Court drive
Shillingford Court	Affected by NHDA	By hand	3 Shillingford Court, Court drive
Shilllingford court boathouse	Affected by NHDA	By hand	Boathouse, Shillingford Court
Shillingford Bridge boat house	Affected by NHDA	By hand	BoatHouse, Wallingford Road
Thame Road verges (N)	Affected by LGS	Email to OCC	
Churchyard	Affected by LGS	Email to PCC secretary - updated contact details since Reg 14	
Thame Road verges (S)	Affected by LGS	Email to OCC	
Poplars & Forest School Copse	Affected by LGS	Email to Upper Farm	
Poplars & Forest School Copse	Affected by LGS	Email to Upper Farm	
Poplars & Forest School Copse	Affected by LGS	Email to Upper Farm	
Land adjacent to bridge (west of road)	Affected by LGS	By hand	BoatHouse, Wallingford Road
Thame Road verges	Affected by LGS	Email to OCC	
Plough Field	Affected by LGS	By hand	Shillingford Farm, Wharf Road

Hazeley Meadows - (1) Jonathan Harry Wharton Hamilton (2) Simon Anthony John Pallett and (3) Stephen Michael Cook as Trustees of the "S M Cook Life Interest Share of the BM Cook Settlement"	Affected by LGS	By hand	Shillingford Farm, Wharf Road
Warwick Spinney - Benson Community Association	Affected by LGS	E-mail	
Plough Field	Affected by Green Gap	By hand	Shillingford Farm, Wharf Road
Carter Jonas (Agent for SM Cook)	Affected by Green Gap	E-mail	
Welbeck Land (acting for SM Cook)	Affected by Green Gap	E-mail	
Cuckoo Pen	Affected by Green Gap	E-mail	
Sue Thirkettle (Landowner)/Rectory Homes	Affected by Green Gap	E-mail	
Sue Thirkettle (Landowner)/Rectory Homes	Affected by Green Gap	E-mail	
SE of Shillingford rbt	Affected by Green Gap	By post - address identified by consulting land registry	Anthony Clifford Anchors of 16 Drake Avenue. Didcot OX11 0AD.
Becky Lewis-Miller	Affected by LGS	E-mail	beckylewismiller@gmail.com
St Laurence School	Added 2018 Consultee - updated e-mail to school office	E-mail	office.3760@st-laurence.oxon.sch.uk
Warborough & Shillingford Preschool	Added 2018 Consultee	E-mail	
Jacqueline Ings-Chambers	Individual respondee to Reg 14	E-mail	
Julian Ings-Chambers	Individual respondee to Reg 14	E-mail	
Thomas Ings-Chambers	Individual respondee to Reg 14	By hand	

Oliver Ings-Chambers	Individual respondee to Reg 14	By hand	
Georgina Ings-Chambers	Individual respondee to Reg 14	By hand	
Robin McClelland	Individual respondee to Reg 14	E-mail	
Mike Bicknell	Individual respondee to Reg 14	E-mail	
Lynda Raynor	Individual respondee to Reg 14	E-mail	
Alison Symonds	Individual respondee to Reg 14	E-mail	
Matthew Symonds	Individual respondee to Reg 14	E-mail	
Ed McGeehin	Individual respondee to Reg 14	E-mail	
Chris Waldron	Organisational - MOD	By post	Ministry of Defence Safeguarding Department, DIO Head Office, Lichfield, WS14 9PY
Peter Canavan	Landowner representative	E-mail	
Beata Ginn	Statutory Consultee - National Highways	E-mail	

5.4 PRE-SUBMISSION NOTIFICATIONS:

Poster below used to promote the Regulation 14 Pre-Submission period

Warborough & Shillingford Revised Neighbourhood Plan

PRE-SUBMISSION CONSULTATION

As part of the requirements of the Localism Act 2011 and Regulation 14 of the Neighbourhood Planning (General) Regulations 2012, The Warborough and Shillingford Neighbourhood Plan team, on behalf of Warborough Parish Council (WPC)*, is now undertaking pre-submission consultation on the Warborough and Shillingford Revised Neighbourhood Plan (WSRNP).

WPC is seeking your views on the WSRNP

This pre-submission consultation will commence from 9am on Friday, 15th November 2024, and the closing date for receipt of representations is 5pm on Thursday, 2nd January 2025.

The revised plan, and supporting materials can be viewed online at: www.ws-pc.org.uk/neighbourhood-plan/

A printed copy of the revised plan, with supporting documents and feedback forms can be accessed at the back of St Laurence Church.

This pre-submission consultation is an opportunity for your feedback to inform the plan before it is submitted to South Oxfordshire District Council (SODC).

Please ensure we receive your feedback by 5pm Thursday, 2nd January 2025 by either:

- the Online Feedback Form (preferred), which is accessible via a link on the WPC website: www.ws-pc.org.uk/neighbourhood-plan/ OR
- posting a completed paper feedback form, found with the plan materials in St Laurence, to: WSRNP c/o The WPC Clerk, Greet Hall, Thame Road, Warborough OX10 7DH

All completed forms received by the above date will be recorded and considered in the subsequent draft. A Consultation Statement including a summary of all comments, and how these were considered, will accompany the WSRNP when it is submitted to SODC. This is followed by an additional consultation opportunity before the plan is formally 'examined' prior to being 'made', when the policies carry full weight in planning matters.

Responses must include your name and address, and are subject to WPC Planning Consultation Privacy Policy, which can be downloaded here www.ws-pc.org.uk/neighbourhood-plan/. In line with SODC's policy on planning responses, photographs or names provided with consultation responses will be used in public documents.

If you have any questions, please email the Warborough & Shillingford Neighbourhood Plan Steering Group: wandsplan2023@googlegroups.com

Thank you for your help & support in the preparation of the WSRNP.

* Warborough Parish Council includes the village of Warborough and the hamlet of Shillingford

Email below sent to residents by Warborough and Shillingford Parish Council.

From: Parish Council Comms via W&S Community warborough-and-shillingford-community+comms at ws-pc.org.uk@gaggle.email> Date: Thu, 14 Nov 2024 at 18:28 Subject: [W&S Community] WSRNP Regulation 14

To: Comms < Comms@ws-pc.org.uk >

Dear Sir/Madam

In relation to the Warborough & Shillingford Revised Neighbourhood Plan (WSRNP), please find attached:

- Regulation 14 Notice
- Planning Policy Consultations, Privacy Policy Warborough Parish Council

Sent on behalf of Warborough Parish Council
*****PLEASE DO NOT REPLY TO THIS EMAIL; ANY COMMENTS OR QUERIES SHOULD BE DIRECTED TO THE PARISH CLERK, clerk@ws-pc.org.uk*****

Poster placement below in the Parish Notice Boards.









5.4.1 Consultee Letters and Notifications

Example Consultee email (general awareness of Regulation 14 consultation):

From: Comms
Sent: 15 November 2024 09:29
To: connections.policy@sse.com <connections.policy@sse.com>
Subject: WSRNP Regulation 14

Dear Sir/Madam

In relation to the Warborough & Shillingford Revised Neighbourhood Plan (WSRNP), please find attached:

Regulation 14 Notice
Planning Policy Consultations, Privacy Policy - Warborough Parish Council

Sent on behalf of Warborough Parish Council

******PLEASE DO NOT REPLY TO THIS EMAIL; ANY COMMENTS OR QUERIES SHOULD BE DIRECTED TO THE PARISH CLERK, clerk@ws-pc.org.uk*****

Regulation 14 Notice attached to the emails and also posted, or hand delivered where required:

Warborough & Shillingford Revised Neighbourhood Plan

PRE-SUBMISSION CONSULTATION

As part of the requirements of the Localism Act 2011 and Regulation 14 of the Neighbourhood Planning (General) Regulations 2012, The Warborough and Shillingford Neighbourhood Plan team, on behalf of Warborough Parish Council (WPC)¹, is now undertaking pre-submission consultation on the Warborough and Shillingford Revised Neighbourhood Plan (WSRNP).

WPC is seeking your views on the WSRNP

This pre-submission consultation will commence from 9am on Friday, 15th November 2024, and the closing date for receipt of representations is 5pm on Thursday, 2th January 2025.

A printed copy of the revised plan, with supporting documents and feedback forms can be accessed at the back of St Laurence Church.

This pre-submission consultation is an opportunity for your feedback to inform the plan before it is submitted to South Oxfordshire District Council (SODC).

Please ensure we receive your feedback by 5pm Thursday, 2nd January 2025 by either:

- the Online Feedback Form (preferred), https://forms.office.com/e/Khc3CTG0Hs OR
 posting a completed paper feedback form, found with the plan materials in St Laurence
- posting a completed paper feedback form, found with the plan materials in St Laurence Church, to: WSRNP c/o The WPC Clerk, Greet Hall, Thame Road, Warborough OX10 7DH

All completed forms received by the above date will be recorded and considered in the subsequent draft. A Consultation Statement including a summary of all comments, and how these were considered, will accompany the WSRNP when it is submitted to SODC. This is followed by an additional consultation opportunity before the plan is formally 'examined' prior to being 'made', when the policies carry full weight in planning matters.

Responses must include your name and address, and are subject to WPC Planning Consultation Privacy Policy, which can be downloaded <u>here</u>. In line with SODC's policy on planning responses, photographs or names provided with consultation responses will be used in public documents.

If you have any questions, please email the Warborough & Shillingford Neighbourhood Plan Steering Group: $\underline{wandsplan2023@googlegroups.com}$

Thank you for your help and support in the preparation of the WSRNP.

* Warborough Parish Council includes the village of Warborough and the hamlet of Shillingford

Privacy Notice attached to the emails and also posted, or hand delivered where required:

Planning Policy Consultations Privacy Policy

Warborough Parish Council

Planning Policy Consultations - Privacy Policy

At Warborough Parish Council, we understand the importance of ensuring that personal data is always treated lawfully and appropriately and that the rights of individuals are upheld.

You have a right to be informed about how and why your personal information is being processed. This document fulfils that obligation and provides specific information relating to how we collect, use and share the data collected through our neighbourhood planning policy consultations.

The parish councils' data privacy notice, Privacy-Warborough Parish Council, set out our obligations under the Data Protection Act_2018 (incorporating the UK General Data Protection Regulation). The Town and Country Planning (Local Planning) (England) Regulations 2012 (as amended) and the Community Infrastructure Levy Regulations 2010 (as amended) set out our statutory planning requirements.

We may appoint a third-party service provider to support our consultations. This can include undertaking consultations on our behalf using different methods to those stated below. The third parties will be required to comply with The Data Protection Act 2018 and UK GDPR. A specific privacy notice will be provided for third party consultations.

Data collection and purpose

Under the Data Protection Act 2018, the legal reason under which we process your data is your given consent.

We may need to collect personal data to enable you to respond to public consultations on planning policy (e.g. the Development Plan, including Local Plan and Neighbourhood Plans), Supplementary Planning Documents, Community Infrastructure Levy, and other planning guidance, strategies and proposals. We may also use your personal data to keep you informed about planning policy consultations.

If you respond through our online surveys your IP address will be collected.

We may ask you to provide your:

- name
- postal address
- email address
- telephone number
- · land ownership/interest in land

Your comments and personal details

Comments will be processed and analysed by the parish council and the Neighbourhood Planning group unless specified otherwise.

- Comments submitted by individuals may be made public (including online publication) alongside the individual's full name. No other contact details will be published.
- Comments submitted by businesses or organisations may be made public (including online publication) alongside the name of the business or organisation provided.
- Comments submitted on behalf of individuals/businesses may be made public (including online publication) alongside the full name of the individual/agent submitting the comments, together with the full name of the individual/business that the submission has been made on behalf of.

Your consultation response, alongside any data provided, is collected and stored securely using our consultation software provider "Microsoft Forms". See <u>Microsoft Services Agreement</u>

Data sharing

We may appoint a third-party service provider to support our consultations or our plan making activities. This can include undertaking consultations or plan making activities on our behalf.

For neighbourhood planning consultations, your name, contact details and comments will be shared with South Oxfordshire District Council and an Examiner appointed by them, in consultation with Warborough Parish Council. Your comments will be considered by the planning Examiner as part of the independent examination of the plan. The Examiner and/or the council may contact you with relevant updates on the plan, or to invite you to discuss your comments at a public examination.

Data retention

Your data will be stored securely by the parish council and, where necessary, the district and / or Planning Inspector/Examiner. It will be retained for up to six years after the relevant plan, document or strategy has been adopted. We will inform you if there is a statutory duty to retain the data for longer than this policy states.

Your rights

Details of your rights are included in the WPC Privacy Notice: <u>Privacy</u> - Warborough Parish Council

Last updated: November 2024

Example Consultee email (Proposed designation as a Non-Designated Heritage Asset, Local Green Space, and/or Green Gap):

From: Comms

Sent: 14 November 2024 18:20

Subject: WSRNP Regulation 14

Dear

In your role as point of contact for the Warwick Spinney, please find attached notification of the Regulation 14 pre-submission consultation for the Warborough & Shillingford Revised Neighbourhood Plan (WSRNP) which includes:

- Designation Letter
- Regulation 14 Notice
- Planning Policy Consultations Privacy Policy Warborough Parish Council

Sent on behalf of Warborough Parish Council

*****PLEASE DO NOT REPLY TO THIS EMAIL; ANY COMMENTS OR QUERIES SHOULD BE DIRECTED TO THE PARISH CLERK, clerk@ws-pc.org.uk*****

Additional Designation Letter attached to the emails and also posted, or hand delivered where required:

The Warborough & Shillingford Neighbourhood Plan Team on behalf of Warborough Parish Council (WPC)* Greet Hall, Thame Road, Warborough OX10 7DH 14th November 2024

Subject: Notification of Proposed Designation in the Warborough and Shillingford Revised Neighbourhood Plan (WSRNP)

Dear Sir/Madam,

We are writing to inform you that an asset you own is being recognised in the WSRNP. This could be one of, or a combination of, the following: Non-Designated Heritage Asset (NDHA), Local Green Space (LGS), or Green Gap (GG).|These designations recognise the contribution, for example, for significant local historical, architectural, character or cultural value to our community.

You will find full details of the pre-submission consultation, as well as an opportunity to review and comment on the proposals from 9am, Friday 15 November:

- On the WPC website www.ws-pc.org.uk/neighbourhood-plan/
- At St Laurence Church, Warborough.

You can provide feedback, by 5pm 2 January, via:

- the link on the WPC website above
- post to the Warborough & Shillingford Revised Neighbourhood Plan Steering group, c/o The WPC Clerk, Greet Hall, Thame Road, Warborough OX10 7DH
- 3. email at wandsplan2023@googlegroups.com

Responses must include your name and address, and are subject to WPC's Planning Consultation Privacy Policy, which can be found here: www.ws-pc.org.uk/neighbourhood-plan/. In line with SODC's policy on planning responses, photographs or names provided with consultation responses will be used in public documents.

If you have any questions, please contact us via email wandsplan2023@googlegroups.com

Thank you for your consideration of this proposal and for your contribution to protecting the heritage and character of Warborough and Shillingford.

Sincerely yours

The Warborough and Shillingford Neighbourhood Planning Team, on behalf of the Warborough Parish Council

 $^\star \textit{Warborough Parish Council administers the village of Warborough and the hamlet of Shilling for details a supplied of the property of th$

5.5 LIST OF RESPONDENTS AND RESPONSES TO PRE-SUBMISSION CONSULTATION (REGULATION 14 CONSULTATION)

- I. Non- Statutory Consultees
- II. Statutory Consultees including Regulatory Bodies
- III. LPA (Local Planning Authority SODC)

I. Non-Statutory Consultees

Ref	Section/Policy	Comment	Response	Action
1	Page 67 - Figure	Figure 47 Local Green Spaces. 04 includes private land in front of a wall and behind	Comment	No change.
	47	railings of 3 The Green North, describing it as a verge which it isn't.	Noted.	
2	Page 67	The key boxed numbers obscure what you are looking at 04 and 06.	Agreed.	The Map of Local Green Spaces in Warborough has been revised so that the key boxed numbers do not obscure other details on the map.
3	Page 67	Additionally, there is inconsistent and incorrect drawing of "Green space" land North and South of The Green. The North includes the road and The South does not. Can share photos of the points if you want.	Agreed.	The Map of Local Green Spaces in Warborough has been revised to accurately reflect green space land north and south of The Green.
4		Supports the Neighbourhood Plan.	Comment Noted.	No change.
5		Supports the Neighbourhood Plan.	Comment Noted.	No change.

6		Supports the Neighbourhood Plan.	Comment Noted.	No change.
7		Supports the Neighbourhood Plan.	Comment Noted.	No change.
8		Supports the Neighbourhood Plan.	Comment Noted.	No change.
9		LGS03 to be included in the table in Policy C3 Local Green Spaces. Happy about Non-designated heritage asset status.	Comment Noted.	LGS03 included in Policy C3 Local Green Spaces table.
10	Page 41	Page 41 – Map of Views View W-V04 is actually W-V14. W-V04 needs to be added (view from Hammer Lane).	Agreed.	The Map of Important Views in Warborough has been revised so that View W-V04 is now labelled as W-V14 and W-V04 (view from Hammer Lane) has been added.
11	Page 48	Page 48 – Housing Objectives 2024 agreed minor change – "To provide existing and future residents with the opportunity to live in decent homes which meet local needs, especially smaller homes and homes for the elderly, whilst protecting existing affordable housing". Need to remove "and providing a mix of housing".	Agreed.	Housing objective has been revised to remove the sentence "and providing a mix of housing".
12	Page 21	I admit to not having read all of the revised plan due to running out of time. I appreciate all the research and work involved but would question the length which is over 400 pages, there is considerable repetition. Will people, most importantly the Planning Officers read it all? I found one 'typo' - Page 21 of Design Code says willow fencing has a short life space - suggest life span. I have not read further than the Design Code and wish that had been in place earlier as already buildings are being extended far beyond a reasonable size and thus changing the face of the village.	Agreed.	The plan has been revised to make it more concise/reduce its size, with supporting information moved to the Appendices. Page 21 revised to say life span, not life space.
13		Supports the Neighbourhood Plan.	Comment Noted.	No change.
14		Supports the Neighbourhood Plan.	Comment Noted.	No change.

5	The updated Neighbourhood Plan is welcomed. However, there are the following	Comment	No change.
	comments which are considered relevant to the updated Neighbourhood Plan which	Noted.	
	would result in the Plan being suitably robust and not subject to challenge. Modification		
	statement - Statement assessing the significant of the changes proposed to the existing		
	NDP The modification statement considers that the changes to the existing		
	Neighbourhood Plan are material but do not change the nature of the Plan. However, it is		
	considered that there may be changes to the Neighbourhood Plan that are material and		
	would change the nature of the Plan. There are six new policies proposed. Policies VC2,		
	VC3, VC4, ENV1, ENV2 and ENV3 are completely new. Whilst these new policies may		
	cover, in some part, issues that are contained within existing policies, they still represent		
	significant additions to the Neighbourhood Plan which would change its nature. There are		
	also changes to the boundaries of the character areas and the inclusion of a new Area of		
	Special Character. In order to ensure that local people are able to fully endorse the		
	updated Neighbourhood Plan and in order for it to be robust at examination stage, it is		
	considered that it is acknowledged that there are material amendments which change the		
	nature of the plan. A referendum on the material changes would therefore be required.		
	This will aid the updated Plan by ensuring that it is robust and has the support of local		
	people.		

16	Policy H2 (infill development) – definition of infill development (page 53 of the draft NP) There is a concern that the definition of 'infill development' is different from the definition found within the existing and emerging Local Plan. In the Draft Neighbourhood Plan, infill development is identified as a site that is: • between two buildings and capable of accommodating one or two houses • not an important open space or feature that adds to the character of the area • visually linked in the sense that the infill does not detract from the existing frontage • not considered backland (building in the rear garden of properties, which can require unsuitable access and reduce the privacy of adjoining properties). Within the existing and emerging Local Plan the definition is: Infill development is defined as the filling of a small gap in an otherwise continuous built-up frontage or on other sites within settlements where the site is closely surrounded by buildings. The scale of infill should be appropriate to its location. In order to meet the basic conditions, a draft Neighbourhood Plan should, amongst other things, be in general conformity with the Development Plan. In order for the draft Neighbourhood Plan to be able to meet this condition it is suggested that the definition of infill development is amended to reflect that within the existing and emerging Local Plan. This will ensure that the draft Neighbourhood Plan is robust and not open to challenge.	Comment Noted.	No change.
17	I was alarmed by some of the language about flood risk. This could have a significant negative affect on the ability of residents to get house insurance. Can you please be careful in the language we use here.	Agreed.	Language to describe flood risk has been reviewed, and where appropriate, changed
18	Asking to extend the CTA to meet their LGS.		

Noted.	

20	The WSNP 2025 is being prepared on the basis that the key strategic policies are contained in the SOLP. South Oxfordshire and Vale of White Horse district councils are working together on a JLP which was submitted for examination on the 9th December 2024. Should the WSNP 2025 progress as drafted and the JLP be adopted in advance of the WSNP 2025 would likely fail to be "in general conformity with the strategic policies contained in the development plan". To avoid this, we suggest progression of the WSNP 2025 is paused and resumed once the JLP is in place. This will provide a sound and stable development plan within which a robust neighbourhood plan can be prepared that can stand the test of time. Should the plan continue on its current course with the aim of the WSNP 2025 being 'made' prior to theadoption of the JLP, it must at the very least include a provision requiring an immediate review of the WSNP 2025 on adoption of the SOLP to ensure the policies within it are up to date and relevant.	Comment Noted.	No change.
21	Ferry House is not of any special interest and holds limited historical significance through its contribution to the setting of nearby designated heritage assets. This is primarily as it uses similar materials to Bridge House and is of a moderately attractive appearance. Shillingford Bridge and Bridge House have existed for several hundreds of years without Ferry House beingthere. Ferry House does not hold the same level of historical significance as Bridge House and The Mews anddoes not contain, as stated in the Issues and Opportunities supporting text above, 'many' qualities, cultural and historic associations that should be preserved and enhanced, to the same level of Bridge House and The Mews. This is reinforced by the WSNP 2025 which confirms that Ferry Houseis not of sufficient historical interest to be a non-designated heritage asset. We therefore request that Ferry House is removed from paragraph 12 for the Issues and Opportunities of Character Area 6.	Comment Noted.	No change.

22	Policy VC1	Regarding non-designated heritage assets, Policy VC1 states that: "The Plan identifies a series of non-designated heritage assets for Warborough—see Figure 16, and Shillingford—see Figure 15. Development proposals affecting an identified non-designated heritage asset should demonstrate how the proposal will preserve or enhance the significance of the asset. Where a proposal would demonstrably harm a non-designated heritage asset, the damage caused to the identity and character of the asset will be weighed against the overall benefits that would arise from the proposed development". The policy explicitly requires development affecting a non-designated heritage asset to preserve or enhance the significance of the asset, and any harm will be weighed against the overall benefits. This is in direct conflict with paragraph 209 of the NPPF 2023 which states: "The effect of an application on the significance of a non-designated heritage asset should be taken into account in determining the application. In weighing applications that directly or indirectly affect non-designated heritage assets, a balanced judgement will be required having regard to the scale of any harm or loss and the significance of the heritage asset". As a result, Policy VC1 and the SWNP does not have regard to national policies and advice and fails to meet condition (a).	Agreed.	Policy VC1 has been revised.
23	Policy VC1	Policy VC1 does not need to replicate national policy, and we therefore recommend that the following text be deleted from the policy: "Development proposals affecting an identified non-designated heritage asset should demonstrate how the proposal will preserve or enhance the significance of the asset. Where a proposal would demonstrably harm a non-designated heritage asset, the damage caused to the identity and character of the asset will be weighed against the overall benefits that would arise from the proposed development." If the Relevant Authority wish to state something in its place, then we suggest you duplicate national policy and state "Development that has an effect on a non-designated heritage asset should have regard for national policy".	Comment Noted.	No change.

24 Policy VC2	Criterion (f) seeks to 'Minimise the impact of disruptive uses or major development on the landscape–including from neighbouring settlements'. The use of the term 'disruptive use' is vague and undefined, and therefore subjective open to interpretation. It is not a term that is used anywhere in the NPPF or the SOLP. As a result, Policy VC2 does not have regard for national policies or advice and fails to meet condition (a) of the Basic Conditions.	Comment Noted.	No change.
25	Criterion (g) requires development to 'Respect the identified important open landscape frontage and open important river frontage shown in Figure 20'. Whilst it is clear where these frontages are situated, it is not clear how development is expected to respect them. Taking the open important river frontage, the description provided in the support text is that: "This is an area alongside the Thames which has a unique waterside frontage. The views of the expansive River Thames are enhanced by its relatively undeveloped nature. Whilst there are some pockets of development outside of the Parish, this remains largely a clear and unobstructed area. It is enjoyed by walkers along the long-distance Thames Path and from the key vantage point on the Listed landmark Shillingford Bridge. There is an overwhelming sense of tranquillity in this area, set within a key landscape environment that warrants future protection from adverse impacts. "Whilst this provides a brief description of the landscape character, it does not provide detail on what aspects of the landscape require protection and how development can successfully protect it. The stretch of river is characterised by human interventions relating to the use of the river over time (such as the tow path) and a more recent leisure uses. This is evident by considerable stretches of hard reinforced bank to support moorings and other structures such as boat houses. It is not clear what "adverse impacts" are alluded to, but we would hope the plan does not wish to stifle the continued evolution of the watercourse to meet the changing demands ofthosewho use it. Greater clarity on the meaning of "Respect the identified important open landscape frontage and open important river frontage shown" is needed as the wording is ambiguous.	Comment Noted.	No change.

26	Policy H2	Policy H2, in part, requires infill development to meet an identified infill definition set out in the supporting text. The supporting text states that: 'In the case of Warborough and Shillingford, infill development is identified as a site that is: • between two buildings and capable of accommodating one or two houses • not an important open space or feature that adds to the character of the area	Comment Noted.	No change.
		visually linked in the sense that infill does not detract from the existing frontage not considered backland (building in the rear garden or properties, which can require unsuitable access and reduce the privacy or adjoining properties)'		
		The NPPF does not provide a definition for infill development which we believe is due to the fact that the acceptability of the location of infill development can vary greatly and so should be determined on a case-by-case basis. The SOLP does provide a definition which is less restrictive than the one above. Policy H2 would therefore fail to be in general conformity with the strategic policies contained in the development plan. The		
		development plan provides a strategy for new homes, which includes windfall units intended to come forward through planning applications, much of which would be infill development. The number of windfall units in the plan is informed by the current infill definition set out in the SOLP. By seeking to enforce a a more restrictive definition the plan is in effect limiting the ability of the area to meet the strategic housing figure set out in the Development Plan. Such a measure would restrict development and conflicts with the social objective for sustainable development set out in paragraph 8 which seeks to		
		'support strong, vibrant and healthy communities by ensuring that a sufficient number and range of homes can be provided to meet the needs of present and future generations'. And therefore condition (d). Policy H2 should be amended to support development within the built-up area of Warborough and Shillingford.		

1		I	T
27	The adopted WSNP 2011 includes a number of policies to support residential development. This included the site allocation in Policy H2 and infill development in Policy H3. The WSNP 2025 has removed the site allocation as permission has been granted for the development and as we have seen, the requirements for Policy H2 are much stricter than in the adopted plan. These changes are negative for the direction of the WSNP 2025 and make it more difficult to gain permission for any new dwelling in the parish. The changes to the standard methodology which have come forward with the current NPPF has increased the total joint need between South Oxfordshire and Vale of White Horse from 24,240 to 42,320 homes. This places an even greater need for neighbourhood plans to actively encourage development, however in this case the WSNP 2025 opposes it. The overall approach to residential development therefore conflicts with the social objective for sustainable development which is 'to support strong, vibrant and healthy communities, by ensuring that a sufficient number and range of homes can be provided to meet the needs of present and future generations'. The approach to housing therefore does not contribute to achieving sustainable development and conflicts with condition (d).	Comment Noted.	No change.
28	One area that the WSNP 2025 doesn't cover is replacement dwellings. This is an important matter given that a reasonable percentage of the parish is situated within flood zones 2 and 3 and therefore at risk of flooding. Residents who own a property that is at risk of flooding may wish to apply for a replacement dwelling to relocate their home to a part of the residential curtilage that is at a lower risk of flooding to avoid potential damage and risk to health. This could be done whilst avoiding any adverse impacts on the character of the area, landscape and where appropriate listed buildings and the conservation area. The addition of such a policy would be beneficial for the community and would comply with the basic conditions. We request that such a policy is included within to the plan.	Comment Noted.	No change.

29		In Policy H1: Housing, the draft neighbourhood plan states that the housing needs of the village are for more small housing units and independent elderly homes. The evidence submitted with the draft plan supports this, however the neighbourhood plan does not seek to allocate any sites for housing. By not allocating any housing sites the opportunity for development to be bought forward in the villages are limited to only infill or subdivision, which will not result in the bringing forward of the development identified as needed in the supporting documents.	Comment Noted.	No change.
30		Overall, the neighbourhood plan appears to be overly anti-development and the concept that no new housing is expected to be delivered up to 2041 other than small infill development does not offer a solution to the housing needs outlined in the supporting documents. The neighbourhood plan does not allow for any growth within the village, or to allow for the village to retain key members of the community through the provision of new housing to meet the needs of the community.	Comment Noted.	No change.
31		The revised draft neighbourhood plan seeks to retain the existing green spaces and to allocate further new local green spaces. In the previous neighbourhood plan 4 green spaces were allocated. The new neighbourhood plan seeks to increase this to 18. Whilst the value placed on green spaces is understood, it is also recognised that the designation of these spaces should not be used to prevent development within an area. The NPPF paragraph 107 states that for local green space to be allocated it must be local in character and not extensive in size. The overall size of the proposed local green spaces being sought to be designated does cumulatively result in an extensive tract of land. Furthermore, there is not clear evidence that the proposed green spaces will meet the requirements to become designated.	Comment Noted.	No change.
32	Policy VC2	Policy VC2 highlights three areas of green space to be retained as a Green Gaps including the proposed development site on Thame Road. Whilst it is understood that the neighbourhood plan plays a pivotal role in preserving the character and identity of the villages, it is felt that by seeking to protect the key potential development sites within the area, it is preventing any potential development opportunities within the village.	Comment Noted.	Green Gap policy has been revised to identify Site 1 as an essential Green Gap and Sites 2 and 3 as gateway sites.

33		The character of the village is frontage development with housing following a linear pattern throughout the village. Should further development be required to come forward during the lifetime of the neighbourhood plan to meet the currently unmet housing needs, the areas proposed to be protected would be the most logical to ensure it retains the existing landscape and development character of the village.	Comment Noted.	No change.
34		The protection of important local views is a vital part of a neighbourhood plan and supports the protection of the character and appearance of the village, ensuring it remains largely similar over time. However, there are concerns that the draft neighbourhood plan seeks to add a further 9 protected local views, in addition to the existing 8 protected views. Whilst views of the open countryside should be protected, it should not be the case that this legislation be used to prevent development within the area. The addition of W-V02.1 as a draft important local view, is considered to not be sound or reasonable. The proposal to add a further protected view to cover the same area appears overly restrictive. Furthermore, the view proposed to be protected does not allow for views into the paddock, or of Wittenham Clumps due to the direction of the proposed protected view.	Comment Noted.	No change.
35	Page 66	The script at Page 66 implies a level of community designation and preservation, which is inappropriate to a fully functioning private farm holding. The farming rights under Agricultural Licence and Planning regulations set the appropriate context for all lands contained within Upper Farm, Warborough. The community has no right whatsoever to determine the operation and appropriate development of agricultural land.	Comment Noted.	No change.
36	Page 66	The script at Page 66 referring to 'enhancing the role and function' and 'the development of local community infrastructure' is wholly inappropriate to a privately operated farm with trespass restriction by law.	Comment Noted.	No change.

37	Policy C3	The 'Additional Spaces' which have come forward on Map Figure 47 and listed under Policy C3 – Local Green Spaces, includes LG.W11 – Poplars and Forest School Copse. There would not appear to be any evidence base to support this proposal including community written responses which can verify that anything more than the sporadic licensed use for educational purposes on a grace-and-favour basis can be any further justified with the private landowner by such designation.	Comment Noted.	School consulted. Amendments made.
38		It is our view that the definition of 'demonstrably special to the local community and holds a particular local significance' is again inappropriate to land forming part of an operational farm without rights of access outside the dedicated footpath.	Comment Noted.	No change.
39	Section 9.3	The statement that Section 9.3 defines beneficial green spaces and that 'they are considered important to protect them to the highest level possible' is a generalisation that does not pass any test in relation to proposal LG.W11 on private farmland. The comment regarding 'does not give right of access' may be true but is not a valid criteria in designation. There is no justification of any aesthetic value.	Comment Noted.	No change.
40	Policy C3	The LGS Inset Map 11 on Figure 47 identifies a woodland copse and agriculturally farmed land. The latter in particular is unjustified in the context of a managed farm.	Comment Noted.	No change.
41		The site is in Flood Zone 1, and whilst the HELAA suggests that the site is not 'suitable' for development because it is Grade 1 agricultural land. Welbeck has, taken expert advice on the matter of the agricultural land, and the development of 4.9 ha of "Best and Most Versatile" agricultural land falls well below the threshold for automatic consultation with Natural England(20ha) it cannot, in the expert consultant's opinion, be considered "significant development of agricultural land".	Comment Noted.	No change.

42	VC1 and VC2	We are not convinced by the evidence which underpins proposed policies VC1 and VC2,	In line with	No change.
		and the proposed Local Green Spaces. These elements of the W&SNDP are therefore not	best	
		robustly justified. Nor has there been any direct consultation or correspondence on the	practise	
		matter of Local Green Space with the landowners	landowner	
			s have	
			been made	
			aware of	
			numerous	
			consultatio	
			n events,	
			and	
			received	
			written	
			individual	
			notification	
			of the	
			Regulation	
			14	
			Consultati	
			on.	
			Comment	
			Noted.	

43	R.E. Plough Field, Welbeck's evidence (prepared by FPCR Environment and Design Ltd) for the planning application, and forthcoming appeal, demonstrates that development of the site could be delivered in a sensitive way, so long as an appropriate landscape scheme is included. With the application for development on the stie, Welbeck submitted a Landscape and Visual Assessment (LVA). The LVA contains an appraisal of landscape value from paragraph 4.26. This examined the role of the site and its immediate context in terms of the range of local factors set out in the Landscape Institute's Technical Guidance Note 02-21, Assessing Landscape Value outside of National Designations. The LVA concluded that the site and its immediate context was of "Medium" landscape value.	Comment Noted.	No change.
44	The assessment of landscape Value in the LVA did not reference the use of the appeal site as part of the wider site for the World Ploughing Contest in 1954. Some information on the history of this event is set out in the Parish Character Appraisal, part of the W&S NDP, dated October 2024. The site for the competition extended a considerable distance towards Benson. A commemorative cairn with a plough was installed on the bend along New Road. Whilst the original Plough was stolen, a replacement has been installed. We have reviewed this information and consider that the use of the site for the competition, will be of local interest, and this contributes towards the factor "associations" when considering landscape value. This does not however change the overall judgement on the landscape value of the site as "Medium".	Comment Noted.	No change.
45	Welbeck acknowledges that development will inevitably alter the site itself, however effects will be localised to the site and its immediate context primarily due to boundary vegetation and enclosure provided by structural planting. The development proposals can follow design guidance relevant to the area to minimise potential effects.	Comment Noted.	No change.

46	Regarding coalescence, Welbeck's evidence demonstrates that existing development on Thame Road already extends and is visible along the western side of the route between Warborough and Shillingford, with no discernible physical gap between the settlements. There is also intervisibility between residential development to the north and south of the site at Gravel Lane and New Road.	Comment Noted.	No change.
47	As such, it is considered that the site itself makes a very limited contribution to any perceived sense of settlement separation. Warborough and Shillingford are already joined by an area of more mixed development, between the historic cores of the villages, which are both designated Conservation Areas.	Comment Noted.	Information submitted as part of a previous appeal rebuttal has been added as supporting evidence.
48	Turning to visual effects, and the potential for development on the site to impact on local character. Welbeck accepts that for residents of New Road and Gravel Lane the development will represent and obvious and recognisable change to their aspect. However, mitigation can be provided by proposed Green Infrastructure and the residential configuration can reduce the effects. Visual effects on residents of Thame Road are likely to be reduced by existing vegetation screening and the distance of new homes from the shared edge, and the potential for landscape planting once it has established and matured.	Comment Noted.	No change.
49	Residents away from the site to the east are likely to experience minor visual effects once development is completed however, these will decrease to negligible once landscape planting establishes and the site integrates with the landscape and settlement context.	Comment Noted.	No change.

50		For users of footpaths in the vicinity Welbeck's evidence demonstrates that effects would be as follows, if development was delivered: Warborough 392/6/30: Moderate Adverse on completion but at year 15, effects are likely to reduce to Minor - Moderate Adverse. Warborough 392/17/10, Bridleway Warborough 392/16/10 and Bridleway Benson 125/10/10: Moderate - Minor Adverse on completion, once planting in the eastern green corridor has established and matured effects are likely to reduce to Minor Adverse. Millennium Way Permissive Path: Minor - Moderate Adverse on completion and reduce to Minor Adverse - Negligible at year 15 Bridleway Warborough 392/15a/10: Minor Adverse - Negligible at completion and reducing to Negligible - Minor Adverse at year 15 routes within North Wessex Downs National Landscape: Minor Adverse - Negligible on completion, as the scheme further integrates with the context through the establishment of proposed vegetation effects will reduce to Negligible routes in the Chilterns National Landscape: Negligible at completion and once planting on the eastern edge further establishes views of the site will be further filtered and softened.	Comment Noted.	No change.
51	Page 91	The suggested justification – on page 91 of the W&SNDP - for creating a Local Green Space of "Plough Field", appears to rest on an assessment that the site is a "public vantage point," and it is of local cultural value. Welbeck notes that there is no mention of 'coalescence' at this point in the W&SNDP.	Comment Noted.	No change.
52		First, there are limited public views across the site. Views are constrained by the hedges at the filed boundary, and there is nothing to suggest that development on the site would reduce of restrict views of the National Landscapes beyond the Parish. Indeed, and to the contrary, development of the site would open up views, and make them truly publicly accessible.	Comment Noted.	No change.

53	Page 15	Second, the cultural value of the site is reduced by the acknowledgement in the Warborough and Shillingford Parish Character Appraisal – page 15 – that the ploughing championship area (and the areas of actual ploughing) – extended well beyond the site itself. Indeed, the site was an access point and partially a space for exhibition so its direct links to the cultural interest, and the location of the cairn are limited.	Comment Noted.	No change.
54		Returning to the continued reference that the site is the "last remaining gap between the villages of Warborough and Shillingford". Welbeck notes that in national planning policy the notion of coalescence is only mentioned in one place, and that is in reference to the purposes of the Green Belt (with our emphasis): "143. Green Belt serves five purposes: a) to check the unrestricted sprawl of large built-up areas; b) to prevent neighbouring towns merging into one another; c) to assist in safeguarding the countryside from encroachment; d) to preserve the setting and special character of historic towns; and e) to assist in urban regeneration, by encouraging the recycling of derelict and other urban land."	Comment Noted.	No change.
55	Policy C3	Therefore, we are very concerned that the Local Green Spaces in general, and specifically at "Plough Field" are an attempt at creating Green Belt. This is something that is a strategic matter, and only acceptable through Local Plans where there are exceptional circumstances (see NPPF paragraph 144). Welbeck also notes that the parish includes an element of the Oxford Green Belt which could have been extended across the whole parish but it was not when first created, nor has it been strategically suggested at any point since.	Comment Noted.	No change.

56	Policy C3	The cumulative effect of the 18 proposed Local Green Spaces, has the potential to conflict with Planning Practice Guidance (PPG) which warns against trying to create a local level Green Belt through a neighbourhood development plan. For the Parish Council's reference, the PPG – which refers to Local Green Space, is as follows: "There are no hard and fast rules about how big a Local Green Space can be because places are different and a degree of judgment will inevitably be needed. However, paragraph 100 of the National Planning Policy Framework is clear that Local Green Space designation should only be used where the green area concerned is not an extensive tract of land. Consequently, blanket designation of open countryside adjacent to settlements will not be appropriate. In particular, designation should not be proposed as a 'back door' way to try to achieve what would amount to a new area of Green Belt by another name."	Comment Noted.	No change.
57		It is noted that in the Steering Group Minutes of 04 October 2024, at paragraph 19.13 that: "Very few examples [of flooding are] caused by river flooding." In the Executive Summary it states that: "In some cases, this is more extreme than the EA mapping for Fluvial and Surface Water" However, Flood risk is assessed against the EA mapping service. These models are regularly updated and importantly calibrated to known flood events as part of the validation checking exercise. This statement therefore is misguided.	Comment Noted.	Supporting evidence of river flooding, as reported by the community, has been inserted into Appendix 6.
58		At the section: Flooding – Parish Catchment Area, it states: "The East side of Warborough is a massive flood plain of +100 hectares" This is incorrect as the agricultural fields are defined as being in Flood Zone 1 and 2 and not the floodplain (Flood Zone 3). The floodplain is concentrated to the River Thames / Thame and not on the surrounding farmland.	Comment Noted.	No change.

59	Regarding surface water, Welbeck notes the following statement in the W&SNDP:	Comment Noted.	No change.
	"Surface water flood risk is heightened by the village ditch systemGiven the ditch system already floods when a flood event happens any additional water pushed into this ditch system by development of grassland /farm area which currently attenuates flood risk, will cause more severe flooding from the ditch system"		
	However, any new development under national guidance is required to adhere to national standards to restrict any surface water runoff to greenfield run off rates. This means that surface water is attenuated within any development proposal thus offering relief to the existing drainage system. Precisely the opposite of draft neighbourhood plan statement:		
	"Properties, driveways, gardens and roads within the parish experience fluvial, surface water and ground water flooding"		
	The Parish council minutes – as noted above – confirm there are very few examples of fluvial flooding.		
60	The W&SNDP "Flood Policy Evidence" references RPS borehole test results to demonstrate a high degree of groundwater risk with ground water identified at 1.5m bgl. However, according to the South Oxfordshire Strategic Flood Risk Assessment, groundwater encountered at this depth is assessed to be low. Groundwater levels are at least 1.5m bgl and therefore not as shallow as the SFRA mapping. Welbeck's site-specific data is superior to the catchment wide assessment of the SFRA which cannot take account of local geological features.	Comment Noted.	No change.
61	The RPS reference to high groundwater is taken out of context. This refers to assessing the suitability of soakaways as part of a SuDS proposal and not in relation to an assessment of flood risk from groundwater. Welbeck agrees that Soakaways are not a suitable form of drainage in this location.	Comment Noted.	No change.

62		There is no evidence of groundwater emergence to the Site and recent additional testing in	Comment	No change.
		November 2024 also indicates that there is no evidence of groundwater emergence to this location. It is not possible for any development to 'displace' groundwater.	Noted.	
63		The W&SNDP "Flood Policy Evidence" fails to acknowledge that RPS states it understands that the soil at the site can become saturated following heavy rainfall events. RPS notes that given the depth of groundwater at the site this saturation is likely to be restricted to topsoil layers only and therefore is not considered to present a significant groundwater flood risk to the site.	Comment Noted.	No change.
64	Figure 8	It is very concerning to read the following comment in the "Flood Policy Evidence" associated with 'Fig. 8': "We recommend there should be no development of Green Field sites in the area marked in blue." Fig 8 is factually incorrect and offers a false depiction of the floodplain as is explained above, the floodplain is delineated by Flood Zone 3, which most of the "blue area" is not.	Comment Noted.	No change.
65		The Parish Council by its own admission accepts there are very few examples caused by river flooding. There is no acknowledgement in the W&SNDP or its supporting information that development can also alleviate flood risk.	Comment Noted.	No change.
66		Finally, there are photographs in the appendices to the W&SNDP which show standing water on ploughed field. We are unable to geolocate pictures 5&6. Picture 7 shows the farmer's drainage ditch to the western boundary taking standing water off the field but retaining on site thereby reducing run off into the drainage network. Importantly all the pictures demonstrate there is no surface water exceedance route and water is retained.	Comment Noted.	No change.

07	this variety and in the WOOND that Washers and Chillie stand on a value in some bind	0	No obours
67	It is vexing to read in the W&SNDP that Warborough and Shillingford operate in some kind	Comment Noted.	No change.
	vacuum from each other. Whilst many of the services for the local community are in	Noteu.	
	Warborough, the primary school is on the border between the two locations, and		
	according to some assessments – which sees 'Green Lane' as the separation between		
	Warborough and Shillingford – the school is in Shillingford. The key point, however, is that		
	the services and facilities of Warborough and Shillingford are shared, many are even		
	named as shared, and to ignore the fact that there is a very sustainable and very well used		
	bus service which the combined community uses is illogical.		
	Objility of and in charles have about for a common fallow and in charles the VAO (VOO between		
	Shillingford includes bus stops for a very regular service – including the X40 / X39 between		
	Oxford and Reading – making is one of the best-connected locations in South Oxfordshire		
	(without a railway station).		
	The proximity to other settlements which may offer different, or a wider variety services		
	and facilities suggests that Warborough and Shillingford should – in operation, and in		
	terms of locational sustainability – be considered as a single location.		
	torms of toodiforal sustainability as considered as a single toodifor.		
	The character of the settlements is a sperate spatial point, which should not cloud the		
	assessment of available services and facilities, and the potential for future growth.		
	accession of a samuel of a samuel of and the potential of fatalogical and		

68	Policy H4	This policy supports new developments that are well-connected to key community facilities via sustainable and accessible pedestrian routes that align with the W&S Design Code. Reference is also made to the Parish Council's traffic survey findings, and addressing any deficiencies related to new development demands. In response to this policy Welbeck emphasises the off-site improvements that are proposed, as part of its development proposal. Welbeck has agreed with Oxfordshire County Council (OCC) that: "the principle of off-site improvement works to the local footways would provide the site with improved connectivity to local amenities and as such, would alleviate any connectivity concerns previously raised by OCC." Policy H4: Parking Provision	Comment Noted.	No change.
69		A key point with which Welbeck is particularly concerned is: "The introduction of significant numbers of motor vehicles which dominate the public realm". Welbeck highlights that its proposed development provides for on-site parking as well as several pedestrian links to the local highway network. As such, the development is not anticipated to cause significant impact in terms of on-street parking within the village. In terms of traffic impact, Welbeck ahs agreed with OCC that: "Traffic impact assessment set out in the Transport Assessment of the proposed access and Shillingford Roundabout is agreed and does not result in a severe impact at these locations."	Comment Noted.	No change.
70		Welbeck also notes that there are concerns raised around vehicles speeding when exiting Warborough to the north. Whilst these are not directly relevant to its proposals, Welbeck has asked Mode to undertake analysis of its survey data, which shows that along New Road, there is a much lower proportion of speeding vehicles, and lower speeds overall.	Comment Noted.	No change.

71	Appendix 9.13	At Appendix 9.13: Pedestrian Links Survey, the point at which Thame Road becomes New Road is identified as a key crossing point that is currently unsafe. However, as part of its proposed development scheme, Welbeck has included a proposed signalised crossing which should alleviate these concerns by providing a safe crossing point nearby. It is also noted that the refusal reasons for Welbeck recent planning application are directly quoted in the accompanying text in the W&SNDP regarding the lack of pedestrian connectivity. It should be noted that this was directly related to accessing the bus stops on the A4074 raod, not other services which are of course very accessible by foot. However, and moreover, as is now agreed with OCC, off-site improvements have been agreed, and previous concerns have been nullified.	Comment Noted.	No change.
72		Overall, the key transport issues mentioned throughout the W&SNDP are parking, traffic, and pedestrian/cycle connectivity through the village. Welbeck is firmly of the view that these issues are covered extensively in potential development proposals, and its land can be developed without any transport harms, and with improvements to the general outlook in the parish.	Comment Noted.	No change.
73	Page 9	The W&SNDP will need to be in conformity with the extant Local Plan at the time of its adoption, which we acknowledge is currently the South Oxfordshire Local Plan 2035. However, South & Vale Councils have now submitted their Joint Local Plan for examination. It is therefore important for the W&SNDP to accurately acknowledge that there is a new strategic plan in preparation and this the Parish Council appears to have done this on page 9. However, the timings of the Joint Local Plan remain unclear, and have the potential to be very drawn out not least because of the very serious issues with the Duty to Cooperate and housing requirements.	Comment Noted.	No change.

74	Associated with the revised NPPF, there is also a new approach to calculating housing	Comment	No change.
	needs. The output of this calculation suggests that the minimum housing needs in South	Noted.	
	Oxfordshire will increase from 579 dwellings per annum (dpa), to 1,242 dpa. Also, in the		
	Vale of White Horse the figures increase from 633 dpa to 949 dpa. It is very likely then that		
	the emerging Joint Local Plan will require further revisions, or a very early review		
	mechanism, and ultimately more housing development sites in sustainable locations.		
	Warborough and Shillingford – combined, given how accessible the two places are to a range of services and facilities – is a sustainable location for development. It is very likely that additional development site can be accommodated in the parish, and the W&SNDP should engage with the opportunity.		

75	Moreover, we suggest that the Parish Council should think carefully about the timing of its	Comment	No change.
	Neighbourhood Development Plan production and consider aligning it more closely to the	Noted.	
	likely revisions, and review of the emerging Joint Local Plan, in light of the new NPPF.		
	We would like to highlight to the Parish Council that the Planning Practice Guidance (PPG)		
	states:		
	"It is important to minimise any conflicts between policies in the neighbourhood plan and		
	those in the emerging local plan, including housing supply policies. This is because		
	Section 38(5) of the Planning and Compulsory Purchase Act 2004 requires that the conflict		
	must be resolved in favour of the policy which is contained in the document to become		
	part of the development plan."		
	(Paragraph: 009 Reference ID: 41-009-20190509)		
	It follows that an emerging Neighbourhood Plan must not introduce unnecessary		
	restrictive policies that could constrain the ability of a future district wide Local Plan to		
	meet its objectives. Our particular concerns here are the Local Green Spaces that are		
	being considered, and the unjustified approach to flooding matters. These matters ought		
	to be a strategic decision, based on the needs of the district and a balance of those needs		
	and meeting them in a sustainable way.		

II. Statutory Consultees including Regulatory Bodies

Ref	Section/Policy	Comment	Response	Action
1		We welcome the production of this neighbourhood plan and are pleased to see that the historic environment of your parish features throughout this draft. Although your neighbourhood area does contain a number of designated heritage assets, at this point we don't consider there is a need for Historic England to be involved in the detailed development of the strategy for your area.	Comment Noted.	No change.
2		Natural England does not have any specific comments on this draft neighbourhood plan.	Comment Noted.	No change.
3	ENV2 - Mitigating Flood Risk	We support the reference to water supply and sewage disposal in Policy ENV2 - Mitigating Flood Risk, but consider it is such an important issue that there should be a separate policy covering water and wastewater/sewerage infrastructure in the Neighbourhood Plan.	Comment Noted.	No change.

4	ENV2 - Mitigating Flood Risk	We consider that Neighbourhood Plan should include a specific reference to the key issue of the provision of wastewater/sewerage and water supply infrastructure to service development.	Comment Noted.	No change.
		PROPOSED NEW WATER/WASTEWATER INFRASTRUCTURE TEXT "Where appropriate, planning permission for developments which result in the need for off - site upgrades, will be subject to conditions to ensure the occupation is aligned with the delivery of necessary infrastructure upgrades".		
		"The Local Planning Authority will seek to ensure that there is adequate water and wastewater infrastructure to serve all new developments. Developers are encouraged to contact the water/waste water company as early as possible to discuss their development proposals and intended delivery programme to assist with identifying any potential water and wastewater network reinforcement requirements. Where there is a capacity constraint the Local Planning Authority will, where appropriate, apply phasing conditions to any approval to ensure that any necessary infrastructure upgrades are delivered ahead of the occupation of the relevant phase of development".		
5		We consider that the Neighbourhood Plan should include the following policy: "Development must be designed to be water efficient and reduce water consumption. Refurbishments and other non-domestic development will be expected to meet BREEAM water-efficiency credits. Residential development must not exceed a maximum water use of 105 litres per head per day (excluding the allowance of up to 5 litres for external water consumption) using the 'Fittings Approach' in Table 2.2 of Part G of Building Regulations. Planning conditions will be applied to new residential development to ensure that the water efficiency standards are met.	Comment Noted.	No change.

6		With regard to surface water drainage, Thames Water request that the following paragraph should be included in the Neighbourhood Plan: "It is the responsibility of a developer to make proper provision for surfacewater drainage to ground, water courses or surface water sewer. It must not be allowed to drain to the foul sewer, as this is the major contributor to sewer flooding".	Comment Noted.	No change.
7		No comments.	Comment Noted.	No change.
8	ENV ₁	The Policy ENV1: Protecting and enhancing nature, and biodiversity net gain identifies that "Where practicable, development proposals should seek to deliver a minimum biodiversity net gain of 20%" The MOD request that; when drafting policy and guidance which addresses biodiversity, ecology, and Biodiversity Net Gain; South Oxfordshire District Council bear in mind that some forms of environmental improvement or enhancement may not be compatible with aviation safety. Where off-site provision is to provide BNG, the locations of both the host development and any other site should both/all be assessed against statutory safeguarding zones and the MOD should be consulted where any element falls within the marked statutory safeguarding zone.	Comment Noted. Agreed.	No change.

9		Enhancements that require or result in the introduction of tall structures (whether temporarily or permanently), or where plants or trees are planted may degrade aviation safety, either by introducing physical obstacles to aircraft, or by degrading or compromising the operation and capability of safeguarded technical assets. Where enhancements include ground works that might result in open water (whether temporarily or permanently), the introduction or plant/tree species that bear berries or fruit, or the introduction of tree species that provide dense canopy, and the enhanced site is within 12.87km of an MOD aerodrome, it is possible that bird strike risk can be introduced or exacerbated to the detriment of aviation safety. In summary, where off-site provision is to provide BNG, the locations of both the host development and any other site should both/all be assessed against statutory safeguarding zones and the MOD should be consulted where any element falls within the marked statutory safeguarding zone.	Comment Noted. Agreed.	No change.
10	ENV ₃	The MOD note proposed Policy ENV3– Climate resilience, renewable energy sources and energy reduction. The MOD has, in principle, no objection to any renewable energy development, but request that the wording of Policy ENV3 is broadened to inform developers that only those applications for development which would not compromise, restrict or otherwise degrade the operational capability of safeguarded MOD sites and/or assets will be supported.	Agreed.	Policy ENV3 has been edited as suggested.

III. LPA (Local Planning Authority – SODC)

Ref	Section/Policy	Comment	Response	Action
1		The addition of a unique number for each paragraph would greatly assist in the ability to reference specific elements of the Plan and ensure it brings the clarity required by the NPPF.	Agreed.	Paragraph numbering added.

2	A new version of the NPPF was released in December 2024. For neighbourhood plans, the policies in the 2024 Framework are to be applied to Plans which are submitted to the District Council under Regulation 15 after 12 March 2025. Plans submitted to the District Council under Regulation 15 before 12 March 2025 should refer to the 2023 Framework. References throughout the Plan should be updated to reflect the correct Framework where relevant, including to specific quotes and page or paragraph numbers which may have changed.	Agreed.	References to the NPPF have been updated following the new version being released in December 2024 and updated in February 2025.
3	The name for the designation "Area of Outstanding Natural Beauty (AONB)" has recently been changed to "National Landscape". All references to AONBs throughout the plan should be updated accordingly.	Agreed.	All references to AONB have been changed to National Landscape.
4	Several of the maps within the plan are of low quality. Additionally, some of the maps are quite small. Both of these factors make these maps difficult to read and understand. We recommend that the maps are improved for clarity and readability. The District Council would be happy to assist with this if required.	Agreed.	Map quality has been enhanced and enlarged.
5	It may not be possible to include screenshots from external websites such as Figure 2 without the proper licensing or references. It is important that you to ensure you have the authority to include images of external sources within your Neighbourhood Plan otherwise such images should be removed.	Agreed.	Images of external sources that are not accompanied by proper licensing and referencing have been removed.

6	Page 5 - 2.2	This paragraph states that the granting of permission for the	Comment	Paragraph removed.
	Sustainable	renovation of St Lawrence House conflicted with Policy H6 of the	Noted.	
	Development -	Warborough and Shillingford Neighbourhood Plan. The Committee		
	Sustainable	Report on the decision notes that whilst the application would		
	Economic	reduce the number of affordable units, the development would		
	Development	result in a significant improvement in the quality of the housing		
	1	stock, therefore bringing it in line with the second element of		
		criterion A in Policy H6. We therefore recommend the following		
		modification to this sentence to recognise that the Parish Council		
		did not support the application, but that it was not in conflict with		
		the Neighbourhood Plan policy: "Whilst Warborough Parish Council		
		objected to it, SODC granted permission for SOHA to renovate St		
		Lawrence House, which reduced affordable units by 3."		
7	Page 8 - 3.	To ensure it is clear that the made WSNP only applies to	Agreed.	Amended text, as
	Background	Warborough and Shillingford, we recommend the following		suggested.
		modification for factual accuracy: "The Development Plan for		
		Warborough and Shillingford currently includes of: • The adopted		
		South Oxfordshire Local Plan 2035 • the made WSNP".		
8	Pages 8 & 9 - 3.	To ensure the Plan accurately reflects the current status of the Joint	Agreed.	Amended text, as
	Background	Local Plan, we recommend the following modification: "The		suggested.
		emerging Joint Local Plan for South Oxfordshire and Vale of White		
		Horse district councils was recently submitted for examination		
		following the conclusion of the is currently at the Regulation 19		
		publicity period stage, where it was which means it is out for a six-		
		week period of public consultation until 12 November 2024." We		
		also recommend that the table of relevant policies in the JLP is		
		removed as these may change following the Examination of the Joint		
		Local Plan.		

9	Pages 9 - 3.	Whilst we support the aims of the Steering Group to look to ensure	Agreed.	Section has been
	Background	that the Plan meets the basic conditions prior to the submission of		removed as no longer
		the document to the District Council, ultimately this is a matter that		necessary.
		will be considered at the independent examination. We therefore		
		recommend the following modification for factual accuracy:		
		"Following the conclusion of the pre-submission consultation,		
		modifications will be made to final version of the Plan in response to		
		the comments received, before it is submitted to the District		
		Council who will undertake a post-submission period of publicity.		
		Following this, the Plan will then be submitted to an Examiner who		
		will assess to ensure its policies meet the basic conditions."		

10	Page 10 - 4. The Warborough and Shillingford Revised Neighbourhood Plan - 4.2. How the WSRNP fits into the Planning System	Whilst we are appreciative that the WSRNP looks to align itself with the JLP, as the document notes it is only a statutory requirement for the Plan to be in general conformity with the adopted strategic policies contained in the development plan for the area. As such, the South Oxfordshire Local Plan 2035 is the more relevant document for the Neighbourhood Plan to give consideration to. Additionally, as mentioned previously, the JLP may be subject to change before adoption. For factual accuracy, we recommend the following modification: "The RP must also be in general conformity with the adopted strategic policies contained in the development plan for the area. The strategic policies for South Oxfordshire are currently contained within the South Oxfordshire Local Plan 2035. SODC, together with Vale of White Horse District Council, is preparing a new Local Plan, referred to as the Joint Local Plan 2041 (JLP) which is scheduled to be adopted in 2025. Whilst it is not a requirement, the RP looks to aligns itself with relevant principles that have emerged up to Regulation 19 consultations of that plan; however, it	Agreed.	Amended text, as suggested.
		is acknowledged that elements of the JLP may change between now and adoption." We also recommend the removal of the following paragraph to avoid duplication as this has already been addressed above in 3. Background: At the time of writing, the Joint Local Plan has now been published for a six-week period under Regulation 19 of The Town and Country Planning (Local Planning) (England) Regulations 2012. Representations are expected to be made during this publication period, which started on 1 October and ends at 11.59pm on 12 November 2024. As also addressed in 3. Background, the current Development Plan for South Oxfordshire includes the South Oxfordshire Local Plan 2035 and adopted Neighbourhood Plans (such as the WSNP). The South Oxfordshire Core Strategy and Local Plan 2011 are no longer part of the Development Plan for the district.		

	To ensure factual accuracy and to remove unnecessary duplication with 3. Background, we recommend that the following is removed: "Currently the development plan in South Oxfordshire, which this RP also aligns with, consists of: • Adopted Local Plan 2035 • South Oxfordshire Core Strategy (2012) • Saved policies of the Local Plan 2011 (2006)."	

11	Page 12 - 4.6. Relationship between Plan objectives and Strategic Environmental Assessment (SEA) Objectives/ Sustainability Appraisal	The District Council is currently in the process of screening the Warborough and Shillingford Neighbourhood Plan to determine if an SEA is needed. The Plan should refer to the result of this screening, which will be published and shared with you once complete.	Agreed.	Reference to SEA Screening Opinion inserted.
12	Page 13 - 5.1 Development context	We recommend the following modification to ensure the Plan accurately reflects the status of the JLP: "In the emerging SODC JLP 2041, produced by South Oxfordshire District Council and Vale of White Horse District Council, Warborough is classified by SODC as a 'smaller village' 'Tier 4".	Agreed.	Amended text, as suggested.
13	Page 17 - The Neighbourhood Plan - Vision, Objectives and Policies	This section refers to planning policies as "planning laws." This is not the correct terminology to use, planning laws refer to acts of parliament such as the Localism Act. Planning policies should be referred to simply as policies. As such, we recommend the following modification to this section: "The WSNP Vision, Objectives and Policies cascaded from a strategic direction (vision), thorough to directions of travel (objectives) and ultimately, planning policies which formed the basis of planning decisions in this parish."	Agreed.	Amended text, as suggested.
14	Page 21 - Character, Design and Heritage	The South Oxfordshire Design Guide has now been superseded by the Joint Design Guide. The reference to this document on this page should be updated to reflect this.	Agreed.	Amended text, as suggested.

15	Pages 22 to 26 - Character Areas	Some of the Issues and Opportunities identified for each of the Character Areas are quite far reaching and some parts are overly restrictive. For example, Issue and Opportunity 1 in each of the Character Areas sets out that 'any development proposal requiring planning permission would need to avoid obscuring the identified views to the countryside'. We recommend this is modified to be more in line with Policy VC3 which sets out that 'Development proposals should maintain and where practicable enhance the following key views.' Additionally, not all of the requirements are related to land use and are therefore outside the scope of neighbourhood planning, such as Issue and Opportunity 15 in CAS5 and Issue and Opportunity 13 in CAS6 which set out matters relating to traffic and suburban clutter. We recommend reviewing these sections to ensure that their contents are appropriate for inclusion within a Neighbourhood Plan and to remove any elements which are not. Please see additional comments relating to the Landscape Character Assessment below starting at Ref 50.	Comment Noted.	Text has been updated to refer to the Joint Design Guide.
16	Page 29 - Character, Design and Heritage	The South Oxfordshire Local Plan 2035 Policy ENV6: Historic Environment follows an approach set out through the NPPF by which development which has an impact on heritage assets may be supported, so long as the adhere to a list of criteria. We also advise against using language such as "will not be supported" in the supporting text to avoid confusion as this reads as Policy text. To ensure the wording in the supporting text of this Policy does not read as Policy text, and to better align the wording with that found in the Local Plan and NPPF, we recommend the following modifications: WPC supports the approach set out in the South Oxfordshire Local Plan 2035 which states that "Proposals for new development should be sensitively designed and should not cause harm to the historic environment. Throughout the parish, we have two conservation areas, listed buildings, a Special Character Area, and Heritage Assets both above and below ground. New	Agreed.	Amended text, as suggested.

		development which has an impact on the identified heritage assets should look to conserve or enhance the significance of the heritage asset and settings".		
17	VC1 - Village Character	The first paragraph references Figure 16; however, it appears that Figure 17 is the correct Figure to reference. We recommend that this is updated.	Agreed.	References to figure numbers have been updated.
18	VC1 - Village Character	Additionally, the second paragraph references Appendix 9.1 but he correct appendix appears to be Appendix 9.2.	Agreed.	References to appendices has been updated.
19	VC1 - Village Character	To enhance the clarity of this policy, we recommend that this list of character areas is removed and replaced with a short sentence referring to the correct character area for the location of the development: "Development proposals should respond positively to the indicative palette of materials in Figure 17 and the relevant identified Character Area details, issues and opportunities as set out in the Character Appraisal (Appendix 9.2 Warborough & Shillingford Character Appraisal 2024), having regard to the details set out for the character area within which the development is located.	Agreed.	Amended text, as suggested.

20	VC1 - Village	We support the proportional approach set out in this policy;	Comment	Amended text, as
	Character	however, we recommend greater clarity that Design and Access	Noted.	suggested.
		Statements are not required on all developments. We also		
		recommend that the phrase "accord with" is replaced with "have		
		regard to" to align with the expectations set out in national policy		
		regarding the use and application of design codes. This modification		
		would make the policy consistent with national policy which states		
		that 'significant weight should be given to development which		
		reflects local design policies and government guidance on design,		
		taking into account any local design guidance and supplementary		
		planning documents such as design guides and codes' (paragraph		
		139 of the National Planning Policy Framework): "As appropriate to		
		their scale, nature and location, development proposals should		
		demonstrate within their Design and Access Statement, if required,		
		or other submitted documentation, how they have regard to each		
		relevant matter set out in the Parish Design Code in Appendix 9.1		
		Warborough & Shillingford Design Code 2024)".		
21	VC1 - Village	Paragraph 3 of the Policy states that "Development proposals which	Agreed.	Policy VC1 C ammended
	Character	harm the potential for the Parish to continue as a location for		for clarity.
		filming for television and film will not be supported." The NPPF		
		states at paragraph 16 that "Plans should contain policies that are		
		clearly written and unambiguous, so it is evident how a decision		
		maker should react to development proposals." The wording of this		
		paragraph does not provide the clarity required by the NPPF and it		
		is ambiguous how this should be applied in practice. We therefore		
		recommend that this paragraph is deleted.		

22	VC1 - Village	New development is likely to result in an increase in parking	Comment	Supporting evidence for
	Character	demand and it would be overly onerous to expect new development	Noted.	VC1 added in Appendix
		not to do so. We recommend that this policy is more closely aligned		8.
		to Policy H4 of the Plan which sets out that "Development should		
		make adequate provision for parking in accordance with		
		Oxfordshire County Council Standards": Development proposals		
		should ensure that provide adequate provision for parking in		
		accordance with Policy H ₄ Parking Provision and with Oxfordshire		
		County Council Standards.		
23	VC1 - Village	The section on Non-Designated Heritage Assets notes that the	Agreed.	Amended text, as
	Character	assets can be seen on Figure 15 and Figure 16. We recommend that		suggested.
		these are replaced with a reference to Appendix 9.5 Table 1 as this		
		more clearly lists the identified assets: "The Plan identifies a series of		
		non-designated heritage assets for Warborough and Shillingford -		
		see Appendix 9.5 Table 1".		
24	Page 32 -	Please note that a more up-to-date Landscape Character Assessment	Agreed.	References to South
	Landscape	has been produced for both South Oxfordshire and Vale of White		Oxfordshire Landscape
	Character	Horse by LUC as part of the new Joint Local Plan Evidence base,		Character Assessment
		which we are now using as our most up to date landscape character		have been updated.
		assessment. We recommend references to the South Oxfordshire		
		Landscape Character Assessment are updated accordingly.		

25	Page 33 - Green	Green Gaps do not hold the same function as Local Green Spaces	Agreed.	Amended text, as
	Gaps	and are not intended to serve a different purpose. We have seen		suggested.
	_	neighbourhood plans successfully incorporate Green Gaps where		
		they are appropriate and justified to ensure any development which		
		occurs within the boundary of the Green Gaps does not individually		
		or cumulatively harm the open character of the identified gap or		
		result in the coalescence of two or more settlements. On this basis,		
		we recommend the following modifications to this section to ensure		
		the Plan is clear on the purpose of designating Green Gaps: "Many		
		terms are used to refer to land between neighbouring settlements		
		that are vulnerable to physical or visual coalescence, including		
		'green gap' as we have used here. The WSRNP prioritises these		
		important spaces because a Green Gap designation:		
		ensures new development occurring within them does not		
		individually or cumulatively harm the open character of the		
		identified gap.		
		• protects against the sprawl and creep of development by requiring		
		that new development does not result in the coalescence of separate		
		settlements, helping to maintain a sense of place and individual		
		identity between areas. Particularly where areas are very different		
		historically as in the case here.		
		• May provide flood prevention: Green spaces can act as natural		
		floodplains, absorbing excess water and reducing the risk of		
		flooding. Even		
		away from river flooding, there are many areas within the Parish		
		where surface water and groundwater levels are high. Such open		
		spaces		
		allow for the containment of such water and prevent further damage		
		to property		
		• may reduce noise, light and air pollution: Trees, hedgerows and		
		other vegetation can help to mitigate noise, light and air pollution		

	from nearby busy roads and nearby settlements * may conserve biodiversity: Green gaps can provide important habitats for wildlife, supporting biodiversity and ecological connectivity. Even on arable fields, the presence of boundary trees and hedgerows is important, as is the opportunity to roam and forage among crops May provide visual amenity: Local gaps can enhance the visual appeal of an area, providing a sense of openness and reducing visual clutter."	

26	Page 34 - Green	As mentioned above, successfully implemented Green Gaps in made	Comment	Amended text.
	Gaps	Neighbourhood Plans are framed to ensure that any development	Noted.	
		which occurs within the boundary of the Green Gaps does not		
		individually or cumulatively harm the open character of the		
		identified gap or result in the coalescence of two or more		
		settlements. As such, we recommend the following modifications to		
		the wording for the identified Green Gaps		
		"As the last remaining field between the two settlements, it is key that any development occurring within this Green Gap should not result in the coalescence of Warborough and Shillingford".		
		"The area around the roundabout has been urbanised with signage and other visual clutter. It is important that any development		
		occurring within this Green Gap does not result in the further		
		urbanisation of this areatakes place. It is essential that the setting of		
		the Shillingford Conservation Area is not eroded further."		

27	Page 35 - Important Open Landscape Frontages	The text in this section suggests that the areas identified as Important Open Landscape Frontages on Figure 20 should be left "undeveloped" and that it is "important to maintain the rural approaches to the village and to ensure that further urbanisation through development or features that has currently taken place does not intrude further into the landscape". When considering the expanse of the area covered and implication of the wording, this wording appears to be overly restrictive. We recommend that this section of the supporting text is amended to clarify that additional landscape mitigation might be needed for development in these locations, rather than placing a blanket restriction on all development:	Agreed.	Amended text.
		"Some areas of the adjacent parishes have been subject to extensive development within recent years. Development in the following areas, as identified in Figure 20, should provide sufficient landscape mitigation to avoid adversely impacting the rural nature of Warborough and Shillingford.		
		1. The approach along Henley Road from Benson is particularly important. Here there is a key low native hedgerow frontage alongside the road, which gives open and expansive views towards the village of Warborough. Where glimpsed views of the built form are nestled among a treelined backdrop to the northwest		
		2. Warwick Spinney, on the Parish Boundary is an important Parish wildlife site, which is often overlooked. Where possible, landscape mitigation in this area should incorporate wildlife corridors.		
		3. To the southwest of Henley Road, the verdant, well wooded edge of the River Thames is apparent and highly visible in this area of low-lying flood plain. A similar view exists on the western edge of		

	Shillingford along Henley Road.	
	Additionally, Neighbourhood Plans do not have the power to determine the outcome of planning applications. Therefore, we recommend the following modification to the supporting text so that it is clear that the policy gives support for certain types of development, rather than states that they would be permitted: "This policy sets out the types of development that would be supported permitted in these important spaces."	

28	Page 36 - Figure 20: Green Gaps and Land Use	It is unclear how has the extent of the green gaps been defined. Green Gap 2 is fairly small and does not appear to be a gap between settlements or areas of a settlement, but rather adjacent to Warborough, whereas Green Gap 3 is particularly large and again appears to be adjacent to the settlement of Shillingford rather than between settlements or areas of a settlement. The justification for these areas and their outer limits does not appear to be fully explained, either within the Plan or the supporting appendices. We recommend clearer justification is given as to their suitability for inclusion within the Plan.	Comment Noted.	Green Gap policy has been revised to identify Site 1 as an essential Green Gap and Sites 2 and 3 as gateway sites.
29	Page 39 - Important Local Views	We recommend a source is provided for the "Landscape Institute" guidance used in this section.	Agreed.	A source has been provided for the Landscape Institute Guidance.
30	VC2 - Landscape and Green Gps	We recommend that this policy is reworded to set out that it should be applied on a proportionate basis to enable it to be applied effectively during the development management process, therefore ensuring the policy has the clarity required by the NPPF. This modification will ensure that the policy recognises that not all developments will need to adhere to the specifications of this policy due to their scale, nature, or location. Criterion 1.d of the policy states "Preserve the view within the Parish as highlighted in policy VC3." As matters relating to the identified views are contained within Policy VC3, we recommend that this criterion is removed. If you chose not to remove this criterion, we recommend that the wording is modified to ensure it is clear how development should respond to the identified views.	Comment Noted.	Policy VC ₂ D has been removed.

31	It is unclear what "including from neighbouring settlements" means	Comment	Criterion 1F has been
	in the context of criterion 1.f. The policies within the Warborough	Noted.	modified to clarify that
	and Shillingford Neighbourhood Plan will only apply within the		the statement is
	boundaries of the designated neighbourhood plan area. We		referring to the impact
	recommend that this wording is removed. We recommend the text		of neighbourhing
	relating to Green Gaps is moved to its own separate list of criterion		settlements on the
	for clarity. As with our comments above, we recommend a		Parish.
	modification to the section relating to Green Gaps to ensure that the		
	policy recognises that Green Gaps do not have the same purpose as		
	Local Green Spaces and are not intended as a blanket restriction on		
	development within their identified areas but instead have been		
	used to ensure any development which occurs within the boundary		
	of the Green Gaps does not individually or cumulatively harm the		
	open character of the identified gap or result in the coalescence of		
	two or more settlements.		

32		We also recommend a modification to criterion g in relation to our above comments on Important Open Landscape Frontages to better connect the policy to this section. We also recommend several small typographical and grammatical modifications: Landscape Character: 1. As appropriate to their scale, nature and location, development proposals should demonstrate how they: a) Preserve or enhance the identified distinctive character of the settlements and wider landscape setting as identified in Figure 18 Key Landscape Characteristics, and in Table 1 of Appendix 9.2 Warborough & Shillingford Character Appraisal 2024 b) Have taken into consideration the recommendations of the Design Code in Appendix 9.1. c) Protect the key valued characteristics that contribute to the Villages'/Parish's character and the recommendations and opportunities identified in Table 1 Landscape Recommendations, above. d) Not significantly obstruct or have an unacceptable impact on the views identified in policy VC3. e) Retain and where possible enhance the tranquillity of the Plan Area. f) Minimise the impact of disruptive uses ormajor development on the landscape g) Respect the identified important open landscape frontage and open important river frontage shown in Figure 20 and incorporate sufficient landscape mitigation to avoid adversely impacting the rural nature of Warborough and Shillingford. Green Gaps:	Agreed.	Amended text, as suggested.
----	--	--	---------	-----------------------------

	2. As appropriate to their scale, nature and location, development proposals within the Green Gaps identified in Figure 20 should demonstrate how they: a) will not diminish the physical and / or visual separation of settlements; and b) will not individually or cumulatively with other existing or proposed development compromise the integrity of the gap.	

33	Figures 24, 25 and 27	Figure 24 is of a low quality and should be improved to ensure readability. It would also be beneficial if all of the identified views are labelled on at least one map, as currently some of the more rural views are not labelled on any of the three relevant Figures. It is also noted that some of the view cones, such as S-Vo8 and S-Vo5 on Figure 27 appear to go beyond the boundary of the Neighbourhood Area. As policies within a Neighbourhood Plan can only affect development within their designated Neighbourhood Area, we recommend these figures are modified so that these lines stop short of the Neighbourhood Area boundary.	Agreed.	Amended, as suggested.
34	VC3 - Local Views	We recommend that this policy is reworded to set out that it should be applied on a proportionate basis to enable it to be applied effectively during the development management process, therefore ensuring the policy has the clarity required by the NPPF. This modification will ensure that the policy recognises that not all developments will need to adhere to the specifications of this policy due to their scale, nature, or location: "As appropriate to their scale, nature and location, development proposals should maintain and where practicable enhance the following key views and vistas as shown in Figure 27 and in the table below:"	Comment Noted.	No change.
35	Page 49 - H1: Housing	To ensure the Plan accurately reflects the latest Development Plan document, we recommend the following modification: "The South Oxfordshire Local Plan 2035 directs development to the main towns and larger villages."	Agreed.	Amended text, as suggested.
36	Page 51 - H1: Housing	We note that the first paragraph on this page appears to address both affordable housing and small/elderly housing interchangeably. For clarity, these are different issues which require differing approaches and policies. Policy H9 of the South Oxfordshire Local Plan sets out how affordable housing should be delivered across the district whilst Policy H11 addresses housing mix. We recommend	Agreed.	Amended text, as suggested.

		that this paragraph is revisited to ensure that this distinction is clear.		
37	Page 51 - H1: Housing	The wording of the first part of this policy is a little unclear. To enhance its clarity and ensure it is more precise, we recommend revising it as follows: "Proposals for more than ten dwellings should deliver an appropriate mix of housing types and sizes, having regard to the local community needs. Particular support will be given to development proposals which deliver independent elderly homes and small housing units".	Agreed.	Amended text, as suggested.
38	Page 51 - H1: Housing	We recommend that the second paragraph is repositioned into the supporting text as the wording is more suitable for inclusion there rather than within the policy itself.	Agreed.	Amended text, as suggested.

39	Page 51 - H1:	This wording of the final paragraph of the policy is a repeat of the	Agreed.	Amended text, as
	Housing	wording which was included in the Submission version of the	U	suggested.
		Warborough and Shillingford Neighbourhood Plan. The Examiner		
		for the Plan recommended the policy be modified stating the		
		following: "I recommend that the second part of the policy is		
		deleted. In doing so I have taken account of the response of the		
		Parish Council to my clarification		
		note. The approach reflects the District Council's housing		
		allocations policy. However, that policy is in relation to its role as		
		the housing authority under the Housing Acts. Plainly SODC's		
		different functions in this area overlap. On the one hand the		
		delivery of affordable housing to development plan standards is a		
		land use issue. On the other hand, the allocation of the housing		
		delivered is not a land use matter.		
		Nevertheless, to take account of its importance to those who have		
		prepared the Plan I recommend that it is replaced within the		
		supporting text."		
		It is not clear why the wording of this paragraph has been reverted		
		to its original wording and recommend that this paragraph is		
		relocated to the supporting text as recommended by the Examiner		
		for the Warborough and Shillingford Neighbourhood Plan. After the		
		final paragraph of supporting text on page 52 add: "On this basis the		
		Plan will expect relevant new developments to secure the allocation		
		of affordable dwellings to the District Council's allocation policy.		
		20% of all new affordable housing in Warborough and Shillingford		
		will, on first letting only, be subject to a local connection – people		
		with a strong local connection to the Parish as set out in SODC's		
		Housing Allocations Policy and whose needs are not met by the		
		open market will be the first to be offered the tenancy or shared		
		ownership of the home."		

40	H2: Infill	We have concerns about the definition of infill within the Plan. The	Agreed.	Amended text, as
		supporting text sets out how infill development should be		suggested.
		considered in the context of Policy H2. Along with other criteria, the		
		support text sets out that infill development in Warborough and		
		Shillingford is identified as a site that is "not considered backland		
		(building in the rear garden of properties, which can require		
		unsuitable access and reduce the privacy of adjoining properties)".		
		This wording is more restrictive than that set out in Policy H16:		
		Backland and Infill Development and Redevelopment of the South		
		Oxfordshire Local Plan which allows for backland development in		
		some circumstances. No clear justification is given as to why a more		
		restrictive policy is required for Warborough and Shillingford than		
		that set out by the District Council. We recommend this element of the supporting text is removed.		
		the supporting text is removed.		
		We recommend that the phrase "accords with" is replaced with "has		
		regard to" 'to align with the expectations set out in national policy		
		regarding the use and application of design codes. This modification		
		would make the policy consistent with national policy which states		
		that 'significant weight should be given to development which		
		reflects local design policies and government guidance on design,		
		taking into account any local design guidance and supplementary		
		planning documents such as design guides and codes' (paragraph		
		139 of the National Planning Policy Framework).		

41	H ₃ : Active Travel	The wording of the first paragraph of the policy is a near repeat of	Agreed.	Amended text, as
		the wording which was included in the Submission version of the	C	suggested.
		Warborough and Shillingford Neighbourhood Plan. The Examiner		
		for the Plan recommended the policy be modified stating the		
		following: The principle of the approach adopted in this policy		
		reflects the nature of the neighbourhood area. Nevertheless, as		
		submitted its first part is both too detailed and impractical to apply.		
		By way of example a proposed development to the south of the		
		A4074 in Shillingford which might otherwise be acceptable on the		
		basis of Policy H ₃ would fail the prescriptive tests of Policy H ₄ due		
		to its inherent inability to be 'linked to the main community		
		facilities including walks, the Green, church, school, post office, pub		
		and public transport by high quality pedestrian routes'. I		
		recommend that this part of the policy is modified so that it take on		
		a more general approach. I also recommend that some of the		
		particular directions of the submitted policy are relocated into the		
		supporting text. It is not clear why the wording of this paragraph has		
		been reverted to its original wording and recommend that this		
		paragraph is replaced with the accepted modified wording provided		
		by the Examiner for the Warborough and Shillingford		
		Neighbourhood Plan, with a modification to recognise the		
		Warborough and Shillingford Design Code and to incorporate the		
		proportionate approach set out in the policy currently.		

42	H ₃ : Active Travel	We also recommend modifications to the supporting text as also	Agreed.	Amended text, as
		recommended by the Examiner for the Warborough and	0	suggested.
		Shillingford Neighbourhood Plan with some minor modifications:		30
		"As appropriate to the nature, scale and location, new development		
		will be supported if it is linked to proposals should be well		
		connected with the existing network of pedestrian links in the		
		neighbourhood area. Where appropriate developments should be		
		arranged so that their designs take account of the existing local		
		footpath network in their immediate locality and should have regard		
		to the principles of the Warborough and Shillingford Design Code."		
		to the principles of the Warborough and Simmigrora Besign code.		
		Between the third and the fourth paragraphs of supporting text on		
		page 55 add: "Policy H4 sets out the Plan's approach to this		
		important matter. The first paragraph sets out an expectation that		
		new developments should be well-connected to the existing		
		network. Where it is practical to do so developments should be		
		linked to the main community facilities including walks, the Green,		
		shop, church, school, post office, pub and public transport, by		
		pedestrian routes that allow sustainable, safe, easy and convenient		
		access and which incorporate high quality green infrastructure."		
43	H ₃ : Active Travel	We support that the first paragraph of the policy is set in a	Comment	No change.
		proportional basis; however, we recommend that part 2 of this	Noted.	C
		policy is reworded so that it is also applied on a proportionate basis.		
		This modification will ensure that the policy recognises that not all		
		developments will need to adhere to the specifications of this policy		
		due to their scale, nature, or location. We also recommend minor		
		modifications to the text for clarity: "Cycle Paths: As appropriate to		
		their scale, nature and location, new development should provide		
		on-site cycle paths both in general, and to facilitate access to the		
		village amenities, transport links and community facilities, and to		
		surrounding settlements. Where relevant, they should also		
		contribute to improvements to existing cycling facilities."		

44	H ₃ : Active Travel	As with the first paragraph of this policy, the wording of the final	Agreed.	Amended text, as
77		paragraph is a near repeat of the wording which was included in the		suggested.
		Submission version of the Warborough and Shillingford		5.188-5.15.II
		Neighbourhood Plan but with references to different documents.		
		The Examiner for the Plan recommended the policy be modified		
		stating the following: "I also recommend a similar approach to the		
		second part of the policy. Its submitted format requires the		
		decision-maker to look at specific details of the Plan's preparation		
		and at the same time come to judgements on the deficiencies both		
		of the existing network and potentially the relationship between		
		new developments and their accessibility to the same network. On		
		this basis the policy would be impractical for SODC to implement		
		on a consistent basis throughout the Plan period. In a similar		
		fashion it would not offer certainty to potential developers. As with		
		the first part of the policy I recommend that this part of the policy is		
		modified so that it takes on a more general approach. I also		
		recommend that some of the particular directions of the submitted		
		policy are relocated into the supporting text."		
		It is not clear why the wording of this paragraph has been reverted		
		to its original wording and recommend that this paragraph is		
		replaced with the accepted modified wording provided by the		
		Examiner for the Warborough and Shillingford Neighbourhood		
		Plan. We also recommend modifications to the supporting text as		
		also recommended by the Examiner for the Warborough and		
		Shillingford Neighbourhood Plan with some minor modifications:		
		"When assessing impacts under this policy, reference should be		
		made to findings and recommendations from the Parish Council's		
		commissioned traffic survey (or any subsequent or amended		
		relevant evidence base document). Any deficiencies identified here		
		should be assessed where new development will add new		
		requirements. Subject to other development plan policies proposals		

enl Pro wa Fol "Th pro sho sur	thance existing public rights of ways and other forms of access. oposals will also be supported which provide new public rights of ays and other forms of access which connect with existing routes." ollowing on from the recommended supporting text above, add: the final paragraph provides a supportive context for such oposals. When preparing development proposals developers ould make reference to the Parish Council's commissioned traffic ricey, or any subsequent or amended relevant evidence base occument, and design their proposals accordingly."		
---	---	--	--

45	H4 - Parking	We recommend that this policy is reworded to set out that it should	Agreed.	Amended text, as
		be applied on a proportionate basis to enable it to be applied		suggested.
		effectively during the development management process, therefore		
		ensuring the policy has the clarity required by the NPPF. This		
		modification will ensure that the policy recognises that not all		
		developments will need to adhere to the specifications of this policy		
		due to their scale, nature, or location: "As appropriate to their scale,		
		nature and location, development should make adequate provision		
		for parking in accordance with Oxfordshire County Council		
		Standards and should:"		
46	H4 - Parking	We also recommend a minor typographical correction to the	Agreed.	
		following text: d) Ensure that where existing parking provision is		
		lost (including through garage conversions), that sufficient parking		
		remains available on site in areas with insufficient space for		
		additional on street parking;		

47	H5 -	This policy wording is a repeat of the wording which was included in	Agreed.	Amended text, as
	Safeguarding	the Submission version of the Warborough and Shillingford		suggested.
	Affordable	Neighbourhood Plan but removed by the Examiner. The Examiner		
	Housing	for the Plan recommended the policy be modified stating the		
		following: "Taking all matters into account I recommend that the		
		policy is simplified in its structure and composition. In doing so I		
		have adopted the approach proposed by SODC. It addresses the key		
		matters and provides a robust basis for future decision making. The		
		Parish Council's commentary about the need for a developer to		
		provide an independent assessment of the long-term retention of		
		affordable housing is more of a process matter than a policy issue. In		
		any event it is addressed as one of the criteria in the recommended		
		modified policy."		
		It is not clear why the policy wording has been reverted to its		
		original wording and recommend that this policy is replaced with		
		the accepted modified wording provided by the Examiner for the		
		Warborough and Shillingford Neighbourhood Plan: Proposals that		
		would result in the loss of existing affordable housing through either		
		redevelopment or change of use will not be supported unless:		
		A. they would result in an increase in the number of affordable		
		houses or a significant improvement in the quality of the existing		
		stock of affordable housing on the site; or		
		B. the affordable houses to be lost are replaced elsewhere in the		
		neighbourhood area; or		
		C. it can be demonstrated that the affordable houses concerned are		
		no longer needed in the neighbourhood area"		

48	C1 - Community	The wording of the second sentence of the first paragraph is a	Agreed.	Amended text, as
	Infrastructure	repeat of the wording which was included in the Submission version		suggested.
		of the Warborough and Shillingford Neighbourhood Plan but		
		removed by the Examiner. The Examiner for the Plan recommended		
		the policy be modified stating the following: "I recommend the		
		deletion of the second part of the policy. It addresses development		
		processes and		
		consultation rather than policy matters directly. Nevertheless, I		
		recommend that the matter is captured (with modifications) in the		
		supporting text."		
		It is not clear why the policy wording has been reverted to its		
		original wording and recommend that this sentence is relocated to		
		the supporting text as recommended by the Examiner for the		
		Warborough and Shillingford Neighbourhood Plan. At the end of		
		the supporting text on page 64 add the following paragraph: "The		
		relationship between new development and community		
		infrastructure is an important consideration in the neighbourhood		
		area. In this context developers are advised to consult early with the		
		Parish Council, SODC, Oxfordshire County Council and the relevant		
		utility providers. This process will help to understand and assess the		
		additional load that the proposed development may have on the		
		neighbourhood area. It will also help to clarify the scale and nature		
		of any appropriate mitigation'.		

49	C1 - Community	The second part of the policy addresses the loss of community	Comment	Information submitted
	Infrastructure	facilities. The scope of this section goes beyond the requirements set	Noted.	as part of a previous
		out in Policy CF1:Safeguarding Community Facilities of the South		appeal rebuttal has been
		Oxfordshire Local Plan in setting out what evidence would be		added as supporting
		required in order to satisfy this policy. No clear justification is given		evidence.
		as to why a more detailed policy is required for Warborough and		
		Shillingford than that set out by the District Council.		
		The policy also only supports development proposals which result in		
		the loss or significant harm to a community facility where it can be		
		demonstrated that it is no longer viable. This is more restrictive		
		than Policy CF1: Safeguarding Community Facilities of the South		
		Oxfordshire Local Plan which also supports the above where it		
		would result in the significant improvement of an existing facility or		
		the replacement of an existing facility equally convenient to the		
		local community it serves and with equivalent or improved facilities,		
		or it has been determined that the community facility is no longer		
		needed. Again, no clear justification is given as to why a more		
		restrictive policy is required for Warborough and Shillingford than		
		that set out by the District Council.		

50	C1 - Community Infrastructure	The policy also only supports development proposals which result in the loss or significant harm to a community facility where it can be demonstrated that it is no longer viable. This is more restrictive than Policy CF1: Safeguarding Community Facilities of the South Oxfordshire Local Plan which also supports the above where it would result in the significant improvement of an existing facility or the replacement of an existing facility equally convenient to the local community it serves and with equivalent or improved facilities, or it has been determined that the community facility is no longer needed. Again, no clear justification is given as to why a more restrictive policy is required for Warborough and Shillingford than that set out by the District Council. On the basis of the above, we recommend that this section of the policy is modified so that it is less restrictive in the one instance and less overly prescriptive in the other so that it sets out that development proposals must provide appropriate evidence but without specifying what that evidence should look like: "Development proposals that will result in either the loss of or significant harm to a Community Facility as defined in Table 2: Community Facilities will not be supported unless;	Comment Noted.	No change.
		, ,		

51	C1 - Community Infrastructure	The final paragraph of this policy currently lacks the clarity required by the NPPF. We recommend a series of modifications to ensure the policy is clear and unambiguous, and to recognise that it will be the development management officers at South Oxfordshire District Council who will determine the outcome of a planning application and not the Parish Council. We also recommend that this section of the policy is reworded to set out that it should be applied on a proportionate basis to enable it to be applied effectively during the development management process: As appropriate to their scale, nature and location, development proposals are expected to: i. Demonstrate that the existing infrastructure is sufficient or can be provided as part of the development; ii. Make provision for connection to high-speed broadband and/or other communication networks, with boxes for technology, services and utilities being carefully sited and masked wherever possible. New cables should be buried if possible; iii. Allow for the use of pushchairs, mobility scooters, etc; iv. Allow social integration in the villages where developments are to be open to the public; v. Show in the Design and Access Statement, if required, or other supporting information, how their design allows for adaptable	Comment Noted.	No change.
		dwellings vi. Provide storage facilities for rubbish receptacles and cycles."		
52	C2 - Improvements to Community Assets	The wording of this policy is a repeat of the wording which was included in the Submission version of the Warborough and Shillingford Neighbourhood Plan. The Examiner for the Plan recommended the policy be modified stating the following: "I understand the approach adopted. However, the planning process primarily addresses development proposals in physical terms. I recommend a modification to bring this clarity to the policy. In doing so I acknowledge that there will often be a direct relationship	Comment Noted.	No change.

		between extension/modification works to a community facility and its viability. I also recommend the deletion of any reference to increased use of the community facility as a result of any physical works undertaken. Plainly the planning process controls the design and mass of buildings. It has no direct control over future levels of use".		
		It is not clear why the policy wording has been reverted to its original wording and recommend that this policy is modified in line with the text recommended by the Examiner for the Warborough and Shillingford Neighbourhood Plan: Proposals for the extension, adaptation or redevelopment of the community facilities identified in Table 2 (Community Facilities) will be supported, provided the resulting improved facilities are appropriate in design terms and will not have an unacceptable impact on the amenities of adjoining residential properties".		
53	C ₃ - Local Green Spaces	We recommend a modification to the text of this policy so that it takes the matter-of-fact approach in the NPPF and so that it recognises that Neighbourhood Plans do not have the power to determine the outcome of planning applications: permitted. New development proposals will not be supported on land designated as Local Green Space except in very special circumstances".	Comment Noted.	No change.
54		We also have the following comments on a number of specific proposed new LGS: We consider that the current numbering scheme for the proposed Local Green Spaces is confusing and ambiguous. For example, proposed Local Green Space 4 in Warborough is separated into five distinct sections. We recommend that this is remedied so that each unique area has its own reference number. You may still wish to group similar LGS together, for example LGS 4 could be broken down into LGS 4a, LGS 4b, LGS 4c, etc.	Comment Noted.	LGS4 and LGS5 have been modified to exclude access points.

	Areas contained with both LGS 4 and LGS 6 in Warborough appear to cover access into properties. We recommend that these are modified to exclude these access points to ensure that they can be maintained and to ensure the proposed LGS are capable of enduring beyond the end of the plan period as required by the NPPF. LGS 5 in Warborough appears to cover the church building of St Lawrence's Church. By their nature, Local Green Spaces should only be applied to green areas and not built structures. We therefore recommend that this LGS is modified to exclude the church structure.		
	The northern boundary of proposed LGS 11 in Warborough does not appear to be based on any clearly defined boundaries and instead appears to cut across an area of farmland. Clarity is required on what makes the area identified demonstrably more special than the remainder of the field.		
55	Some of the proposed new LGS, such as LGS 2 and LGS 3 in Shillingford, fall within land already covered by the Green Belt. National Guidance states that "If land is already protected by Green Belt policy consideration should be given to whether any additional local benefit would be gained by designation as Local Green Space." it is not clear how these spaces would benefit from designation as Local Green Spaces on top of the protection already afforded to them by Green Belt policies. We recommend greater detail is provided as to why these sites require additional protection.	Comment Noted.	No change.

56	We also note that LGSo4 in Shillingford overlaps with identified	Comment	No change.
	Green Gap 1. The Examiner for the Sutton Courtenay	Noted.	
	Neighbourhood Plan in Vale of White Horse commented the		
	following on a similar issue: "I am not satisfied that the two policies		
	can operate effectively alongside each other on the same parcel of		
	land. I have reached this conclusion for two reasons. The first is that		
	the two policies perform different functions. The GG policy's focus is		
	on the separation of settlements. The local green space policy's focus		
	is on safeguarding green spaces in accordance with the principles in		
	Section 8 of the NPPF. The second is that if parcels of land were		
	designated both as a GG and as a local green space VWHDC would		
	need to assess affected planning applications against two policies		
	with different purposes. This will not bring the clarity required by		
	the NPPF".		
	We encourage you to consider if it is appropriate to look to		
	designate the same parcel of land as both a Local Green Space and a		
	Green Gap, and if one of the designations is more appropriate than		
	the other for this location.		

57	E1 -	The wording of this policy is a near repeat of the wording which was	Agreed.	Amended text, as
	Enhancement of	included in the Submission version of the Warborough and		suggested.
	Employment	Shillingford Neighbourhood Plan. The Examiner for the Plan		
	Facilities	recommended the policy be modified stating the following: "The		
		first part of the policy has regard to national policy and is in general		
		conformity with the strategic policies in the development plan. I		
		recommend two modifications. The first corrects the name of the		
		organisation referenced in its third criterion. The second ensures		
		that any such development has to comply with all of the three		
		criteria. The second part of the policy seeks to apply the same		
		criteria to proposals outside the built-up area. However, the policy		
		tests are different in countryside locations. On this basis I		
		recommend a modification so that this aspect of the policy takes on		
		a more generalised format.".		
		It is not clear why the policy wording has been reverted to its		
		It is not clear why the policy wording has been reverted to its original wording and recommend that this policy is modified in line		
		with the text recommended by the Examiner for the Warborough		
		and Shillingford Neighbourhood Plan: "The development of new		
		employment facilities within the built-up area of the village will be		
		supported subject to the following criteria:		
		i. the proposal respects the character and appearance of the		
		immediate locality in terms of its height, scale, design and massing;		
		ii. the proposal does not cause an unacceptable impact on the		
		amenities of nearby residential properties; and		
		iii. the proposal provides adequate parking, servicing and access		
		arrangements in accordance with the most recently published		
		standards of Oxfordshire County Council.		

58	Figure 52 and 53	We recommend against using the words "Biodiversity Local Green Space" on these figures as Local Green Spaces refer to a specific designation. We recommend the use of "Local Biodiversity Area" instead to ensure the plan brings the clarity required by the NPPF. It is also unclear what the numbers 1-5 are referring to on Figure 53. This information should be added to the key for the map to ensure it has the clarity required by the NPPF. These figures and figures in other documents such as the Strategy for People and Nature in Warborough and Shillingford should be reviewed carefully to make sure that the identified areas are consistent across all figures/maps (e.g. the boundary of the Clay's Orchard Local Wildlife Site are shown on only some maps in the documents). Some additional Priority habitats (most notably ponds) could be incorporated in the	Comment Noted.	No change.
		requirements to protect existing and create new priority habitats.		
59	ENV1 - Protecting and enhancing nature, and biodiversity net gain	In the first and second paragraphs on page 76 it breaks down the policy into part A and part B. It is not clear which sections of the policy ENV1 these refer to as the policy is not subdivided in this way. We recommend that either the supporting text or policy is modified to ensure consistency. This policy would read better if named: "Protecting and enhancing nature, and achieving biodiversity net gain".	Comment Noted.	No change.
60	ENV1 - Protecting and enhancing nature, and biodiversity net gain	We recommend the word "native" is removed from criterion vi, as well as criterion a and criterion c of the Wildlife Buffers and Enhancements sections. With the impacts of climate change, species selection will need to become more diverse and robust to ensure the establishment of a future tree stock that is both climate and more disease resilient. To do this we need to move away from the ethos of retaining and planting just native trees. However, on some ecologically sensitive sites the planting of native trees and flora may still be preferable due to their associated wildlife habitats.	Comment Noted.	Text inserted to explain that non-native plants may be appropriate but would need justifying.

61	ENV1 -	We recommend the following modification to enhance the clarity of	Agreed.	Amended text.
01			Agreeu.	Amended text.
	Protecting and	this section and to ensure the wording follows the NPPF mitigation		
	enhancing	hierarchy more closely: ii) avoid, mitigate or where necessary,		
	nature, and	compensate impacts on important local habitats and wildlife sites,		
	biodiversity net	especially Parish Biodiversity Sites and Local Wildlife Sites as		
	gain	identified in Figure 53.		
62	ENV1 -	We recommend the following modification to criterion vi to	Agreed.	Amended text.
	Protecting and	combine it with criterion vii and viii, and to move the final element		
	enhancing	of criterion vi into criterion i. We also recommend that specific		
	nature, and	reference is made to the mitigation hierarchy as set out in the Local		
	biodiversity net	Plan and NPPF. This will ensure the plan brings the clarity required		
	gain	by the NPPF and avoids elements of repetition: "vi) Avoid the		
		unnecessary loss of mature trees, hedgerows, orchards or scrubland.		
		Where the loss of any of these assets is unavoidable, development		
		proposals should be assessed against the Mitigation Hierarchy as set		
		out in the Local Plan and NPPF". Delete criterion vii and viii.		
63	ENV1 -	We recommend that the current criterion viii is modified to instead	Agreed.	Amended text.
	Protecting and	focus on the need for developments to demonstrate how retained		
	enhancing	and created habitats will be designed and managed (e.g. with		
	nature, and	landscaping management plans): demonstrate how retained and		
	biodiversity net	created habitats will be designed and managed, such as through the		
	gain	use of landscape management plans;"		

64	ENV1 - Protecting and enhancing nature, and biodiversity net gain	We also recommend a number of small modifications to this policy to ensure that it brings the clarity required by the NPPF. "i) ensure that existing wildlife habitats are safeguarded, retained and enhanced, particularly those identified as priority habitats as well as other forms of wildlife corridor or specific biodiversity areas." "iii) provide corridors of land including public footpaths and bridleways of significant local recreational and amenity value, especially in the areas identified in Figure 53;" "iv) incorporate appropriately designed sustainable drainage systems based on the local geology and soils." "x) robustly demonstrate that result in run off of surface water does not run into the existing stream and ditch network of the village but flows through a sustainable drainage system with appropriate regard to maintaining and enhancing biodiversity."	Agreed.	Amended text.
65	ENV2 - Mitigating Flood Risk	We recommend that this policy is reworded to set out that it should be applied on a proportionate basis to enable it to be applied effectively during the development management process, therefore ensuring the policy has the clarity required by the NPPF. This modification will ensure that the policy recognises that not all developments will need to adhere to the specifications of this policy due to their scale, nature, or location: "As appropriate to their scale, nature and location, development proposals shoulDd demonstrate that they will:"	Comment Noted.	Policy reworded to include reference for new housing.
66	ENV2 - Mitigating Flood Risk	It is not appropriate to require developers to consult with Thames Water in criteron d of this policy as this may not always be required. Planning practice guidance encourages early engagement between local planning authorities and water/sewerage companies where water quality is likely to be a significant planning concern. Ultimately, the decision to grant or refuse a planning application rests with the District Council, who will take into account all relevant planning considerations and not just the advice from one	Comment Noted.	Policy criterion reworded to include the condition if new sewage processing is enabled by the development.

		consultee. In order to ensure the policy is not overly onerous, we recommend is criteron is deleted.		
67	ENV3 - Climate resilience, renewable energy sources and energy reduction	We recommend a number of modifications to this policy to ensure that it brings the clarity required by the NPPF and to align with the expectations set out in national policy regarding the use and application of design codes.	Agreed.	Amended text.
68	Page 82 - ENV2 - Mitigating Flood Risk	Change Figure 46 to 57.	Agreed.	Amended text, as suggested.
69	ENV2 - Mitigating Flood Risk	Not exacerbate surface water flooding as highlighted on figure 57 and groundwater drainage as highlighted by the High Groundwater Levels modelled within the Strategic FRA Level-1-SFRA.pdf and flooding problems as highlighted in Figure 58 and detailed within Appendix 9.6 Flooding Report.	Agreed.	

70	Policy consistent with national policy which states that 'significant	Comment	No change.
70	weight should be given to development which reflects local design	Noted.	The enamed
	policies and government guidance on design, taking into account	110cca.	
	any local design guidance and supplementary planning documents		
	such as design guides and codes' (paragraph 139 of the National		
	Planning Policy Framework. We also recommend a modification to		
	the wording relating to the identified views to align it more closely		
	with Policy VC ₃ and to ensure that it is not overly onerous:		
	"Proposals for new housing or adaptions to existing properties		
	which include measures to reduce energy consumption, and the		
	adoption of renewable energy sources highlighted in the Design		
	Code will be supported".		
	"C. 1 A 11 1 C. C. 1		
	"Solar Arrays will be supported on agricultural land of Grade 4 or		
	below (in accordance with DEFRA's ALC) as long as they maintain		
	and where practicable enhance the Designated Views (Policy VC ₃)		
	or Biodiversity habitats (Policy ENV1), do not increase the risk of		
	flooding and have regard to the Design Code."		
	"The use of low carbon or renewable energy and heat plans,		
	provided that they do not conflict with the NPFF requirement to		
	protect and enhance valued landscapes such as Conservation Areas		
	or sites of Biodiversity and they have regard to the Design Code;"		
	"The building of "low carbon homes" through the use of sustainable		
	building materials, the sustainable use of resources and high energy		
	efficiency levels as long as they have regard to the Design Code."		

71		We also note that the policy refers to Historic England Guidance. As these documents are intended as guidance and have not been examined, the policy cannot require development to be compliant with them. We therefore recommend the following modification: "Proposals for adapting historic buildings for energy and carbon efficiency will be supported where it can be demonstrated that they have regard to Historic England Guidelines."	Agreed.	Amended text, as suggested.
72	Key Views Assessment - Inventory of Views	This table lists that some views are of "High" sensitivity whilst others are of "Medium" sensitivity; however, the relevant policy makes no distinction between these two. We that Policy VC3 is modified to address how views of different sensitivity should be managed. It may also be helpful to recognise that not all change will be adverse, there can be changes which are beneficial.	Agreed.	Clarification between high and medium sensitivity inserted into Character Appraisal.
73		We recommend the Plan looks to address Self-Build Homes alongside affordable homes in the relevant policies.	Comment Noted.	Revised text to include support for self-build homes that fulfil infill requirements.
74	Design Code	The new NPPF was released on 12/12/2024. References throughout the Plan should be updated to refer to this where relevant, including to specific quotes and page or paragraph numbers which may have changed.	Agreed.	References to the NPPF have been updated following the new version being released in December 2024 and updated in February 2025.
75	Design Code	Several of the maps within this document are of low quality. This makes these maps difficult to read and understand. We recommend that the maps are improved for clarity and readability. The District Council would be happy to assist with this if required.	Agreed.	Map quality has been enhanced and enlarged.

76	Design Code	There appears to be a degree of duplication between this document, the Warborough and Shillingford Landscape Character Assessment, and the Warborough and Shillingford Strategy for People and Nature, such as matters relating to trees and hedges, views, housing density, NDHAs, local building forms, windows and others. We recommend that these areas of duplication are avoided by ensuring the relevant information is included in only one of the documents. This will ensure that the documents have the clarity required by the	Agreed.	Amended text to limit duplication.
77	Page 1 - Design Code	NPPF. The first paragraphs states 'this character appraisal should be read alongside the design code' – the document names should be switched as this document is the design code.	Agreed.	Amended text, as suggested.
78	Page 12 - Design Code	Picture caption needs to be amended as it currently reads: 'such as xxx'	Agreed.	Amended text, as suggested.
79	Page 27 - Design Code: Code WS.No1 - Biodiversity	The Neighbourhood Plan sets out a requirement for 20% BNG at Policy ENV1; however, this code only asks for 10%. This discrepancy should be addressed.	Agreed.	
80	Landscape Character Assessment	The new NPPF was released on 12/12/2024. References throughout the Plan should be updated to refer to this where relevant, including to specific quotes and page or paragraph numbers which may have changed.	Agreed.	References to the NPPF have been updated following the new version being released in December 2024 and updated in February 2025.

81	Landscape Character Assessment	As mentioned above, a more up-to-date Landscape Character Assessment has been produced for both South Oxfordshire and Vale of White Horse by LUC as part of the new Joint Local Plan Evidence base, which we are now using as our most up to date landscape character assessment. We recommend including references to this new document within the assessment and incorporating some of its findings where relevant. Additionally, there are other parts of assessments produced for the JLP, such as that on tranquillity, which may be of relevancy for the Warborough and Shillingford NDP Review.	Agreed.	References to the latest up to date Landscape Character Assessment have been inserted.
82	Section 1.3 - Landscape Character Assessment	Several of the maps within this document are of low quality. This makes these maps difficult to read andunderstand. We recommend that the maps are improved for clarity and readability. The District Council would be happy to assist with this if required.	Agreed.	Map quality has been enhanced and enlarged.
83	Section 2.3 - Landscape Character Assessment	This section is quite challenging to follow, it would be worth rephrasing to make it clear how the character appraisal has been produced.	Agreed.	Amended text, as suggested.
84	Landscape Character Assessment	Only references existing development plan, no reference to the emerging JLP.	Agreed.	Amended text, as suggested.
85	Page 7 - Landscape Character Assessment	The last paragraph in this section contains no full stops, making it unclear and difficult to read. We recommend rephrasing to improve the clarity of the text.	Agreed.	Amended text, as suggested.

86	Page 22 -	The key for this Map shows areas of historic interest, but the	Agreed.	Amended, as suggested.
	Landscape	corresponding map does not have those shown, these should be		
	Character	added. The table on the left contains a list of the proposed non-		
	Assessment -	designated heritage assets in Warborough; however, it is not clear		
	Heritage Assets	where on the map each of these are located. The map and table		
	Map	should be updated with unique numbers for each proposed non-		
	(Warborough)	designated heritage asset so that it is clear and unambiguous.		
87	Page 23 - Landscape Character Assessment - Heritage Assets Map (Shillingford)	As with above, the table on the right contains a list of the proposed non-designated heritage assets in Warborough; however, it is not clear where on the map each of these are located. The map and table should be updated with unique numbers for each proposed non-designated heritage asset so that it is clear and unambiguous.	Agreed.	Amended, as suggested.
88	Landscape Character Assessment - Key Elements Maps	The key for these maps lists that they identify important hedgerows, hedgerows with trees, boundary tree belt and tree cover. It appears thatmost if not all of the hedgerows and trees within the identified area are included. There does not appear to be a clear justification as to why all of these are important within the document. We recommend specific important hedgerows and trees are identified and justified, rather than placing a blanket restriction over all of them, as this will ensure the document is not overly onerous and can be applied more effectively.	Comment Noted.	Justification as to the importance of hedgerows, hedgerows with trees, boundary tree belt and tree cover inserted.

89	Landscape Character Assessment - Issues and Opportunities	As mentioned above at Ref 15, elements of these sections are quite far reaching and some parts are overly restrictive, such as requiring development to not obscure identified views. Additionally, not all of the requirements are related to land use and are therefore outside the scope of neighbourhood planning, such as matters relating to traffic and suburban clutter. As this is an assessment, it is important that it is framed correctly by describing, analysing and making recommendations, not setting requirements. We recommend reviewing these sections to ensure that their contents are appropriate for inclusion within a Neighbourhood Plan and to remove any elements which are not.	Agreed.	Amended, as suggested.
90		The new NPPF was released on 12/12/2024. References throughout the Plan should be updated to refer to this where relevant, including to specific quotes and page or paragraph numbers which may have changed.	Agreed.	References to the NPPF have been updated following the new version being released in December 2024 and updated in February 2025.
91		As mentioned above, a more up-to-date Landscape Character Assessment has been produced for both South Oxfordshire and Vale of White Horse by LUC as part of the new Joint Local Plan Evidence base, which we are now using as our most up to date landscape character assessment. We recommend including references to this new document within the assessment and incorporating some of its findings where relevant. Additionally, there are other parts of assessments produced for the JLP, such as that on tranquillity, which may be of relevancy for the Warborough and Shillingford NDP Review.	Agreed.	References to the latest up to date Landscape Character Assessment have been inserted.
92		Several of the maps within this document are of low quality. This makes these maps difficult to read and understand. We recommend	Agreed.	Map quality has been enhanced and enlarged.

		that the maps are improved for clarity and readability. The District Council would be happy to assist with this if required.		
93		The name for the designation "Area of Outstanding Natural Beauty (AONB)" has recently been changed to "National Landscape". All references to AONBs throughout the document should be updated accordingly.	Agreed.	All references to AONB have been changed to National Landscape.
94		We recommend the word "native" is removed in relation to trees and hedgerows. With the impacts of climate change, species selection will need to become more diverse and robust to ensure the establishment of a future tree stock that is both climate and more disease resilient. To do this this we need to move away from the ethos of retaining and planting just native trees. However, on some ecologically sensitive sites the planting of native trees and flora may still be preferable due to their associated wildlife habitats.	Comment Noted.	No change.
95	Page 25 - Figure 24	This figure contains two labels stating "Inside the Green Belt" and "Outside the Green Belt"; however, it is unclear what specifically these are referring to. If the intention is that the Green Areas are within the Green Belt and the Blue/Purple Areas are outside the Green Belt, this could be better explained through the use of a colour coded key to ensure the document has the clarity required by the NPPF.	Comment Noted.	No change.
96	Page 29	The text on this page states "These corridors often coincide with Green Gaps and views, which are explored in the WSRNP Design Guide and Character Assessment" There does not appear to be a document called the "Design Guide and Character Assessment", as such, we recommend this is modified to read either "Design Code" or "Character Appraisal", depending on which document is the correct one to reference here.	Agreed.	Amended text, as suggested.

97	Page 30 - Figure 26	The key for this figure states that it shows areas within the built environment identified as LGS; however, these do not match the	Agreed.	Amended, as suggested.
		identified LGS within the Plan. We recommend that this figure is		
		either updated to show the LGS as proposed in the Neighbourhood		
		Plan itself, or that these areas in the Figure are renamed as 'Local		
		Green Spaces' refer to a specific statutory designation.		27. 1
98		For each of the Opportunities and Recommendations sections, we	Comment	No change.
		recommend the following modifications: These sections should	Noted.	
		recognise that it may not always be practical or achievable to		
		maintain all trees/hedgerows/grassland. Instead, these sections		
		should set out a sequential approach to mitigation as addressed in		
		our comments on Policy ENV1 of the Neighbourhood Plan; for example: "Development proposals should avoid the unnecessary loss		
		of existing woodland. Where this is not possible, proposals should		
		adequately mitigate, or, as a last resort, compensate for the loss of		
		any existing woodland. Enhancements to existing woodlands should		
		be informed by the areas identified in the Treescapes biodiversity		
		benefits findings."		
99	Page 6 - 2.2	Amend: The WSNP allocated 4 areas as LGSs. The People and	Agreed.	Amended text, as
	Sustainable	Nature Strategy for Warborough & Shillingford (PNSWS), identified		suggested.
	Development - c.	additional sites to set aside as LGSs, as well as a list of sites are		
	Designate	identified as Local Biodiversity Areas, Green Corridors, and a Green		
	Biodiversity	Gap		
	Areas,			
	Local Green			
	Spaces			
	and Local Gaps			
100	Page 8 - 3.	Amend: "The original plan was 'made' in October 2018 following a	Agreed.	Amended text, as
	Background	referendum with over 90% support from parishioners and forms		suggested.
		part of SODC's development plan."		

101	Page 27 - VC1 - Character, Design and Heritage	Amend: "The proposed NDHAs are shown in figures 15 and 16 below and listed in Appendix 9.5 Table 1, as well as the Character Appraisal."	Agreed.	Amended text, as suggested.
102	Page 33 - Green Gaps	Amend: "The WSRNP prioritises these important spaces because a Green Gap designation:"	Agreed.	Amended text, as suggested.
103	Page 60 - H5: Safeguarding Affordable Housing	Amend: "The Parish has a small number of existing affordable housing units, supported by 2021 census data showing proportions of dwelling stock by council tax band, figure 44"	Agreed.	Amended text, as suggested.
104	Page 64	Bullet point 2, 3, and 9 appear to be cut off.	Agreed.	Amended text, as suggested.
105	Page 71 - Environment	Amend: "To ensure relevant agencies work together to provide adequate surface water drainage and reliable sewerage works."	Agreed.	Amended text, as suggested.
106	Page 76 - Environment	"Green Infrastructure such as open green space, wild green space, allotments, and green walls and roofs can also be used to create connected habitats suitable for species adaptation to climate change as well as providing multiple recreation, health and wellbeing benefits for people."	Agreed.	Amended text, as suggested.
107		All NPPF references should be updated to reflect the December 2024 version of the NPPF.	Agreed.	References to the NPPF have been updated following the new version being released in December 2024 and updated in February 2025.
108	ENV01	It is recommended that Oxfordshire's Tree Policy is referenced in the supporting text of this policy to support points vi), a) and d) of the policy itself.	Agreed.	Amended text, as suggested.

109	ENV01	The policy also seeks to secure a 20% net gain in biodiversity (whereas the national requirement is only 10%). The policy states 'Where practicable, development proposals should seek to deliver a minimum biodiversity net gain of 20%'. The phrase 'where practicable' is very ambiguous and could be more clearly defined.	Agreed.	Amended text, as suggested.
110	ENV01	The policy should clearly set out whether this 20% net gain in biodiversity applies to Householder level development (which is currently exempt from the national 10% net gain in biodiversity). If it does, then careful consideration should be given as to how householders demonstrate net gain as a full BNG metric could be prohibitively expensive for householders.	Agreed.	Amended text, as suggested.
111	ENV01	Finally, the policy should clearly outline what evidence is required to demonstrate a 20% net gain in biodiversity as well as to demonstrate where a 20% gain in BNG is not 'practicable'.	Agreed.	Amended text, as suggested.
112	ENV ₀₂	Point e) of the policy should be specific about which building regulations Approved Document it refers to. In this case it is the optional requirement outlined in Regulation 36 of Approved Document G.	Agreed.	Amended text, as suggested.
113	ENVo3	Point 2) of the policy states: 'Solar Arrays will be supported on agricultural land of Grade 4 or below (in accordance with DEFRA's ALC) as long as they do not impact negatively on any Designated Views or Bio-diversity habitats, do not increase the risk of flooding and do not conflict with the Design Code.' Much of the Neighbourhood Plan area is within the Green Belt. The NPPF does not consider Solar Arrays 'not inappropriate' development for the Green Belt. As such the wording of the policy should be amended to make it clear that Solar Arrays will not be supported in the Green Belt.	Agreed.	Amended text, as suggested.
114		Point 3) of the policy states: 'All new dwellings must include electric vehicle charging points.' There should be more clarity on whether this means 1 EV charging point per dwelling or per parking space.	Agreed.	Amended text, as suggested.

115		Oxfordshire County Council's Local Transport and Connectivity Plan (LTCP). This is the statutory Local Transport Plan for the county. We would recommend that the Warborough and Shillingford Neighbourhood Plan refers to this and policies align to it.	Agreed.	Amended, as suggested.
116	Page 25 - Point 15	Notes the importance to "slow traffic down and reduce street clutter" which we support. There is an opportunity to link this to the council's adopted Vision Zero Strategy and Action Plan and further consideration for this point should be given to the importance of promoting active travel.	Agreed.	Amended, as suggested.
117	Page 35	Notes the importance to "slow traffic down and reduce street clutter" which we support. There is an opportunity to link this to the council's adopted Vision Zero Strategy and Action Plan and further consideration for this point should be given to the importance of promoting active travel.	Agreed.	Amended, as suggested.
118	H2 - Infill Development	Appears to promote delivering car parking facilities for development. We recommend this policy is re-worded to clearly indicate all development must align with Oxfordshire's Car Parking Standards, as the county's LTCP actively discourages car parking in favour of active and sustainable travel modes.	Comment Noted.	No change.
119	H ₃ - Active Travel	We support the promotion to create active travel routes within the parish. We would suggest reference is given to county-wide policies to align with LTN 1/20, with specific reference noted to Oxfordshire's Cycling Design Standards.	Agreed.	Amended, as suggested.
120	H ₃ - Active Travel	New developments will require a travel plan if it is over the thresholds as set out in the OCC guidance document - Transport for new developments; Transport Assessments and Travel Plans.	Agreed.	Amended, as suggested.
121	H3 - Active Travel	There is also an opportunity, for Policy H ₃ , to consider and promote sustainable last mile delivery options for any new development. This includes considering loading and access requirements of new development and options such as e-cargo bikes or e-mobility	Agreed.	Amended, as suggested.

		scooters. The policy should also link specifically to transport user hierarchy.		
122	H4 - Parking Provision	Currently appears to be written to favour the creation of car parking provision. It should be noted that this contrary to Oxfordshire's LTCP and we recommend removing phrases such as "providesand arranges parking at all stages of such development" (see, p58) instead, placing greater emphasis on new development creating links and connections for active and sustainable travel, as the council's position is to encourage a reduction in car parking.	Comment Noted.	No change.
123	H4 - Parking Provision	There is opportunity to strengthen this policy to include a reference to Oxfordshire's LTCP to deliver developments that prioritise walking, cycling and shared transport in the first instance. This would algin to Policy 12 of the LTCP.	Comment Noted.	No change.
124	C3 - Local Green Spaces (Figure 47)	Appears to allocate the greening of the highway. Any greening of the highway must be delivered in consultation with Oxfordshire County Council	Agreed.	Amended, as suggested.
125	Pages 22 to 26 - CA1	'The level of through traffic has steadily increased over time which detracts from the visual appeal, in addition to noise and air pollution. Where traffic calming measures are considered, these should be rural in nature and not add urban clutter to the street scene through excessive signage, road markings, or built features.' The Highway Authority appreciate the desire to retain the rural nature of area and therefore it would be useful if you could indicate what sort of measures you are envisaging. Calming measures often require signage and road markings therefore clarification is required on what calming measures would be excepted by the neighbourhood.	Agreed.	Amended text, as suggested.

126	CA1, CA2, CA3,	' Any new parking proposals should be well screened and not	Agreed.	Amended text, as
	CA ₄ , CA ₅ and	result in the loss of native trees and plants or expansive areas or		suggested.
	CA6	hard surfacing.' The Highway Authority is unlikely to support a		
		dedicated parking proposal, especially within the built-up areas of		
		Shillingford and Warborough. Additional vehicle parking would		
		encourage travel into Shillingford via private vehicle, in turn,		
		exacerbating traffic and congestion through the village - an issue		
		which the plan states out in CA1 point 7 (above).		
127	CA1, CA5	'The wide characteristic verges are also at threat from being surfaced	Comment	No change.
		and used for parking. Such verges should be protected from future	Noted.	
		development and urbanisation. Although specific verges have not		
		been identified, verges can sometimes be land classified as public		
		highway. Where land has highway status, this takes legal		
		precedence over the rights of the sub soil owner and no works can		
		take place without the County Council's approval.		
128	CA ₅	'The busy Henley Road detracts from the historic qualities of the	Agreed.	Amended text, as
		area. There is much suburban clutter which has crept in.		suggested.
		Opportunities to slow traffic and reduce clutter would be		
		supported.' Please can you expand/clarify on what the 'clutter' is.		
		The Highway Authority appreciate the desire to retain the historic		
		nature of area and therefore it would be useful if you could indicate		
		what sort of measures you are envisaging. Calming measures often		
		require signage and road markings therefore clarification is required		
		on what calming measures would be excepted by the		
		neighbourhood.		

129	CA6	The busy Wallingford Road detracts from the qualities of the area There is also much suburban clutter which has crept in. Opportunities to further slow traffic and reduce visual clutter would be supported. Please can you expand/clarify on what the 'clutter' is. The Highway Authority appreciate the desire to retain the historic nature of area and therefore it would be useful if you could indicate what sort of measures you are envisaging. Calming measures often require signage and road markings therefore clarification is required on what calming measures would be excepted by the neighbourhood	Agreed.	Amended text, as suggested.
130	Page 31 - VC1 - Village Character	The policy states, 'Any proposal which could bring about an increased demand for parking or loss of car parking, particularly where it would have an adverse impact on the street scene or cause a loss to green spaces and gardens in identified problem areas identified in policy H4 Parking Provision, would not be supported'. This shall be amended to: 'Proposals should provide cycle and vehicle parking in accordance with Oxfordshire County Council standards. Proposals shall be supported by adequate footway and cycleway links to access local amenities, and where possible, access to public transport routes. It would be difficult to assess a proposal on its likelihood for bringing an increased demand in parking / loss in parking around the wider neighbourhood area. Due to the impracticalities in assessing this, the text should be removed from the policy. However, officers can assess if a proposal is supported by adequate footway/cycleway links and access to public transport. These links provide people the opportunity to choose active/sustainable modes of travel rather than travel by private vehicle. Amending the policy to the recommended wording would be in line with Oxfordshire County Council principles and allow officers to carry out an effective assessment.	Agreed.	Amended text, as suggested.

131	Page 54 - H2 -	'Infill development within the built-up area of Warborough and	Agreed.	Amended text, as
٠٫٠	Infill	Shillingford will be supported where it meets the identified infill	1.51.000.	suggested.
	Development	definition above and accords with the Design Code in Appendix 9.1		saggestea.
	Development	and will:		
		ii) provide secure vehicle access which does not impact highway		
		safety, and provides vehicles with appropriate parking and turning		
		arrangements; and		
		iii) Provide safe and secure access for cyclists and pedestrians; and'		
		shall be amended to:		
		'Infill development within the built-up area of Warborough and		
		Shillingford will be supported where it meets the identified infill		
		definition above and accords with the Design Code in Appendix 9.1		
		and will:		
		ii) provide vehicle access designed in accordance with the		
		appropriate design safety standards and, as such, does not impact		
		highway safety; and		
		iii) provide vehicle/cycle with parking and turning arrangements in		
		accordance with Oxfordshire County Council design and parking		
		standards; and		
		iv) Provide safe and secure access for cyclists and pedestrians; and		
132	Page 56 - H3 -	'These footways should incorporate links with existing footway	Agreed.	Amended text, as
	Active Travel	networks and should be in accordance with the principles of the		suggested.
	(Links to	Warborough and Shillingford Design Code.' Shall be amended to:		
	Community	'These footways should incorporate links with existing footway		
	Facilities and	networks and should be in accordance with the principles of the		
	Services)	Oxfordshire Street Design Guide and Warborough and Shillingford		
		Design Code.		

133	Page 56 - H3 - Active Travel (Cycle Paths)	New development should provide on-site cycle paths both in general, and to facilitate access to the village amenities, transport links and community facilities, and to surrounding settlements. They should also contribute where relevant to improvements to existing cycling facilities.' Shall be amended to: 'New development should provide on-site and off-site cycle paths both in general, and to facilitate access to the village amenities, transport links and community facilities, and to surrounding settlements. They should also contribute where relevant to improvements to existing cycling facilities. All new and improved cycle paths and facilities are required to be designed in accordance with Oxfordshire Cycling Design Standards and LTN 1/20	Agreed.	Amended text, as suggested.
134	Page 56 - H3 - Active Travel (Cycle Paths)	*Please clarify (and amend accordingly) if it is cycle track or cycle path which is being referred to here: • 'Cycle paths': a route designated for cycling that is off the highway network. • 'Cycle track': a physically separated path for cyclists that is apart of the highway but segregated from motor vehicle traffic.	Agreed.	Amended text, as suggested.
135	Page 56 - H3 - Active Travel (Cycle Paths)	**All pedestrian and cycle routes will be required to be designed in accordance with Local Transport Note (LTN) 1/20. Rural routes must consider this design standard and seek to provide suitable designs that accord with Policies 1, 2, 3b & c and 4b in the LTCP and with the County's public rights of way requirements in accordance with Policy 5 of the LTCP and OCC's adopted Rights of Way Management Plan 2015- 2025.	Agreed.	Amended text, as suggested.
136	Page 56 - H3 - Active Travel (Footpaths)	The policy states, 'Where possible, footpaths should be routed to provide separation between road traffic and people'. Please clarify – are you referring to 'footpaths' or 'footways'? • "footpath" means a highway over which the public have a right of way on foot only, not being a footway; • "footway" means a way comprised in a highway which also	Agreed.	Amended text, as suggested.

		comprises a carriageway, being a way over which the public have a right of way on foot only;		
137	H3 - Active Travel (Traffic Evidence)	This section should be removed from the policy. When assessing proposals for new development, officers cannot take into account a traffic survey which has been provided by the neighbourhood plan. If a traffic survey is necessary for the assessment of the proposal this will be provided by the developer and accompany the planning application.	Comment Noted.	No change.
138	Page 59 - H4 - Parking Provision	d) Ensure that where existing parking provision is lost (including through garage conversions), that sufficient parking remains available on site on areas with insufficient space for additional onstreet parking; should be amended to: d) Ensure that where existing parking provision is lost (including through garage conversions), that sufficient parking remains available on site.	Agreed.	Amended text, as suggested.
139	Page 59 - H4 - Parking Provision	Developments must also provide cycle parking in line with Oxfordshire County Councils Parking Standards. Cycle parking should be secure and provided in convenient locations. Developers should refer to Oxfordshire's Cycling Design Standards.	Agreed.	Amended text, as suggested.
140	Page 63 - Community Infrastructure - Table 2	Cycleways should be included. The plan states there is lack of sufficient cycleways within the neighbourhood.	Agreed.	Amended text, as suggested.

141	Page 64 - Community Infrastructure Evidence	Point 3 sentence is incomplete.	Agreed.	Amended text, as suggested.
142	Page 69 - C3 - Local Green spaces	A number of the local green spaces identified appear to be within highway. We recommend checking that all green spaces are not within highway. If you require plans please request them at www.oxfordshire.gov.uk/highwaysearches Where land has highway status, this takes legal precedence over the rights of the sub soil owner and no works can take place without the County Council's approval. The highway status of the land means that the public have the right to pass and repass over it and public utilities have the right to site equipment on or within it. It is unclear how any green space status could affect this, or the County Council's ability to carry out any highway works or improvements in the future and we would not want to fetter this ability in any way.	Agreed.	Amended, as suggested.
143	Pages 106 to 107 - Traffic/Transport 2021	The plan states 'However, there are significant changes to the use of a vehicle for travelling to work. In 2011, 12.1% of residents in employment worked mainly at or from home. In 2021, this had increased to 49.4%. In 2011, we saw that 76.8 of employed adults, who do not work from home, drive to work. In 2021, the figure is similar at 77.5%. The fact that despite a significant increase in the number of people working from home, we see no corresponding drop in car ownership adds weight to the argument that a car is essential for everyday use for residents in the Parish to access local services.' The 2021 survey data was undertaken in March 2021 at which time the government was progressing its 'four-step roadmap' back to 'normal life' following national lockdowns and the roll-out of Covid vaccines. The 'stay at home' rule was still in force until the end of	Agreed.	Amended, as suggested.

		March 2021. As such, only 'key workers' were able to travel for work, while many others were on furlough and working from home. Additionally, many people remained fearful of travelling even when permitted and travel abroad for pleasure was still prohibited. Therefore, the results of the 2021 census should be treated with a degree of caution.		
144	Pedestrian Links Page 110, Paragraph 9.13 - Survey 2024	The plan states 'See WSRNP Pedestrian Links Survey Reg 14 in 'Supporting Documents' on the WPC NP website.' Any scheme within the highway will need to be approved by Oxfordshire County Council and accord with relevant standards set out in Oxfordshire Street Design Guide and the Local Transport Connectivity Plan. Reference to the specific documents should be made in this section.	Agreed.	Amended, as suggested.
145	VC ₃	Policy VC ₃ of the pre-submission version of the Warborough and Shillingford Neighbourhood Plan is not in conformity with the adopted Oxfordshire Minerals and Waste Local Plan (OMWCS), in particular Policy M8, as it could hinder or prevent the possible future working of the mineral resource within the MSA. Therefore, we are seeking changes to Policy VC ₃ , as well as requesting appropriate reference to the OMWCS and the MSAs within the Neighbourhood Plan.	Agreed.	Amended, as suggested.

146	VC3	Policy VC3 seeks to maintain and enhance Important Local Views, some of which fall across the adopted MSA areas (see list below). It is requested that the policy wording is amended so that future working and extraction of mineral is not hindered or prevented, and therefore in accordance with Policy M8 of the OMWCS. Local Views which fall on an MSA: W-Vo3 CV8.0 W-Vo4 S-Vo1 W-Vo5 S-Vo2 W-V12 S-Vo3 W-V13	Agreed.	Amended, as suggested.
		We suggest the following amendment: Policy VC3 – Local Views. Development proposals* should maintain and where practicable enhance the following key views and vistas as shown in Figure 27 and in the table below: * With the exception of mineral workings in the Mineral Safeguarding Area. We would also suggest that the following is added to the supporting text for Policy VC3, to provide clarity on mineral development. Mineral development is considered a temporary development, and any views will be restored in accordance with the agreed restoration plan.		

5.6 COMMUNITY SURVEY FROM APRIL 2016

See - https://www.ws-pc.org.uk/wp-content/uploads/2025/03/WSRNP-Consultation-Statement-Appendix-5.6.pdf

5.7 GLOSSARY OF ACRONYMS AND TECHNICAL TERMS

NP Neighbourhood Plan, also referred to as Neighbourhood Development Plan, the mechanism introduced to enable local communities to influence local planning matters

PC [Warborough and Shillingford] Parish Council

SODC South Oxfordshire District Council

WSNP Warborough and Shillingford Neighbourhood Plan 2018

WSRNP Warborough and Shillingford Reviewed Neighbourhood Plan 2025